# Curvature-Constrained Data Collection Planning Dubins Traveling Salesman Problem with Neighborhoods (DTSPN) and Dubins Orienteering Problem with Neighborhoods (DOPN)

Jan Faigl

Department of Computer Science
Faculty of Electrical Engineering
Czech Technical University in Prague

Lecture 08

B4M36UIR - Artificial Intelligence in Robotics



#### Overview of the Lecture

- Part 1 Curvature-Constrained Data Collection Planning
  - Dubins Vehicle and Dubins Planning
  - Dubins Touring Problem (DTP)
  - Dubins Traveling Salesman Problem
  - Dubins Traveling Salesman Problem with Neighborhoods
  - Dubins Orienteering Problem
  - Dubins Orienteering Problem with Neighborhoods
  - Planning in 3D Examples and Motivations



# Part I

# Part 1 – Curvature-Constrained Data Collection Planning



Outline

- Dubins Vehicle and Dubins Planning
- Dubins Touring Problem (DTP)

**Dubins Vehicle and Dubins Planning** 

- Dubins Traveling Salesman Problem
- Dubins Traveling Salesman Problem with Neighborhoods
- Dubins Orienteering Problem
- Dubins Orienteering Problem with Neighborhoods

DTP

■ Planning in 3D — Examples and Motivations

Planning in 3D

Jan Faigl, 2023 B4M36UIR – Lecture 08: Data Collection with Dubins Vehicles 4 / 69

#### Motivation – Surveillance Missions with Aerial Vehicles

 Provide curvature-constrained path to collect the most valuable measurements with shortest possible path/time or under limited travel budget.



- Formulated as routing problems with Dubins vehicle:
  - Dubins Traveling Salesman Problem with Neighborhoods;
  - Dubins Orienteering Problem with Neighborhoods.



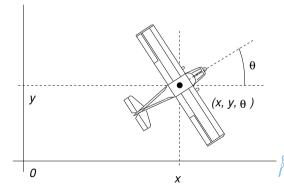
### **Dubins Vehicle**

- Non-holonomic vehicle such as car-like or aircraft can be modeled as Dubins vehicle:
  - Constant forward velocity;
  - Limited minimal turning radius  $\rho$ ;
  - Vehicle state is represented by a triplet  $q = (x, y, \theta)$ , where
  - Position is  $(x, y) \in \mathbb{R}^2$ , vehicle heading is  $\theta \in \mathbb{S}^2$ , and thus  $q \in SE(2)$ .

The vehicle motion can be described by the equation

$$\begin{bmatrix} \dot{x} \\ \dot{y} \\ \dot{\theta} \end{bmatrix} = v \begin{bmatrix} \cos \theta \\ \sin \theta \\ \frac{u}{\rho} \end{bmatrix}, \quad |u| \le 1,$$

where u is the control input.



# Optimal Maneuvers for Dubins Vehicle

- For two states  $q_1 \in SE(2)$  and  $q_2 \in SE(2)$  in the environment without obstacles  $\mathcal{W} = \mathbb{R}^2$  the optimal path connecting  $q_1$  with  $q_2$  can be characterized as one of two main types
  - CCC type: LRL, RLR;
  - **CSC** type: LSL, LSR, RSL, RSR;

where S – straight line arc, C – circular arc oriented to left (L) or right (R).

L. E. Dubins (1957) - American Journal of Mathematics

- The optimal paths are called Dubins maneuvers.
  - Constant velocity: v(t) = v and minimum turning radius  $\rho$ .
  - Six types of trajectories connecting any configuration in SE(2). (Without obstacles)
  - The control u is according to C and S type one of three possible values  $u \in \{-1,0,1\}$ .

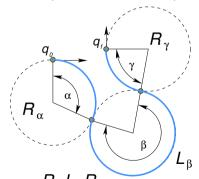


#### Parametrization of Dubins Maneuvers

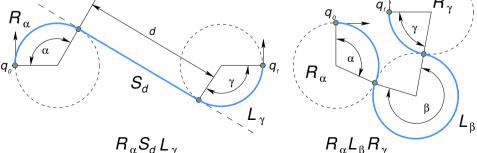
• Parametrization of each trajectory phase connecting  $q_0$  with  $q_f$ :

$$\{L_{\alpha}R_{\beta}L_{\gamma},\ R_{\alpha}L_{\beta}R_{\gamma},\ L_{\alpha}S_{d}L_{\gamma},\ L_{\alpha}S_{d}R_{\gamma},\ R_{\alpha}S_{d}L_{\gamma},\ R_{\alpha}S_{d}R_{\gamma}\}$$

for  $\alpha \in [0, 2\pi)$ ,  $\beta \in (\pi, 2\pi)$ ,  $d \ge 0$ .



Notice the prescribed orientation at  $q_0$  and  $q_f$ .

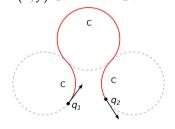


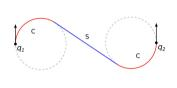


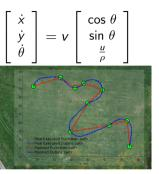
B4M36UIR - Lecture 08: Data Collection with Dubins Vehicles

# Multi-goal Dubins Path

- Minimal turning radius  $\rho$  and constant forward velocity  $\nu$ .
- State of Dubins vehicle is  $q = (x, y, \theta), q \in SE(2)$ ,  $(x,y) \in \mathbb{R}^2$  and  $\theta \in \mathbb{S}^1$ .







Smooth Dubins path connecting a sequence of locations is also suitable for multirotor aerial vehicle.

- Optimal path connecting  $q_1 \in SE(2)$  and  $q_2 \in SE(2)$  consists only of straight line arcs and arcs with the maximal curvature, i.e., two types of maneuvers CCC and CSC and the solution can be found analytically. (Dubins, 1957)
- In multi-goal Dubins path planning, we need to solve the underlying TSP.

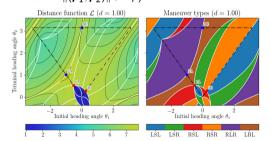



## Difficulty of Dubins Vehicle in the Solution of the TSP

For the minimal turning radius  $\rho$ , the **optimal path** connecting  $\mathbf{q}_1 \in SE(2)$  and  $\mathbf{q}_2 \in SE(2)$  can be found analytically.

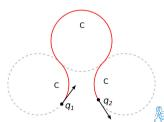
L. E. Dubins (1957) - American Journal of Mathematics

- Two types of optimal Dubins maneuvers: CSC and CCC.
- lacksquare The length of the optimal maneuver  ${\cal L}$  has a closed-form solution.
  - It is piecewise-continuous function; Can be computed in less than 0.5 μs
  - (continuous for  $||(\boldsymbol{p}_1, \boldsymbol{p}_2)|| > 4\rho$ ).









# Dubins Traveling Salesman Problem (DTSP)

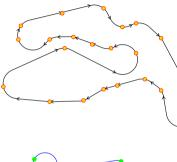
- Determine (closed) shortest Dubins path visiting each  $\mathbf{p}_i \in \mathbb{R}^2$ of the given set of *n* locations  $P = \{ \boldsymbol{p}_1, \dots, \boldsymbol{p}_n \}$ .
- 1. Permutation  $\Sigma = (\sigma_1, \dots, \sigma_n)$  of visits (sequencing). Combinatorial optimization
- 2. Headings  $\Theta = \{\theta_{\sigma_1}, \theta_{\sigma_2}, \dots, \theta_{\sigma_n}\}, \ \theta_i \in [0, 2\pi), \ \text{for } \boldsymbol{p}_{\sigma_i} \in P.$ Continuous optimization
- DTSP is an optimization problem over all possible sequences  $\Sigma$  and headings  $\Theta$  at the states  $(\boldsymbol{q}_{\sigma_1}, \boldsymbol{q}_{\sigma_2}, \dots, \boldsymbol{q}_{\sigma_n})$  such that  $\boldsymbol{q}_{\sigma_i} = (\boldsymbol{p}_{\sigma_i}, \theta_{\sigma_i}), \ \boldsymbol{p}_{\sigma_i} \in P$

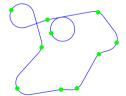
$$\mathsf{minimize}_{\, \boldsymbol{\Sigma}, \boldsymbol{\Theta}} \qquad \sum_{i=1}^{n-1} \mathcal{L}(\boldsymbol{q}_{\sigma_i}, \boldsymbol{q}_{\sigma_{i+1}}) + \mathcal{L}(\boldsymbol{q}_{\sigma_n}, \boldsymbol{q}_{\sigma_1})$$

subject to

$$\boldsymbol{q}_i = (\boldsymbol{p}_i, \theta_i) \ i = 1, \dots, n,$$

where  $\mathcal{L}(\boldsymbol{q}_{\sigma_i}, \boldsymbol{q}_{\sigma_i})$  is the length of Dubins path between  $\boldsymbol{q}_{\sigma_i}$ 





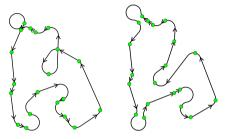


# Challenges of the Dubins Traveling Salesman Problem

- The key difficulty of the DTSP is that the path length mutually depends on
  - Order of the visits to the locations:
  - Headings at the target locations.

We need the sequence to determine headings, but headings may influence the sequence.

- The Dubins TSP is sequence dependent problem.
- Two fundamental approaches can be found in literature.



- 1. Decoupled approach based on a given sequence of the locations, e.g., found by a solution of the Fuclidean TSP
- 2. **Sampling-based** approach with sampling of the headings at the locations into discrete sets of values and considering the problem as the variant of the **Generalized TSP**.

Besides, further approaches are

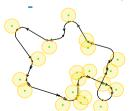
- Genetic and memetic techniques (evolutionary algorithms);
- Unsupervised learning based approaches.

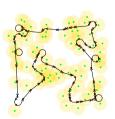




# Existing Approaches to the DTSP(N)

- Heuristic (decoupled & evolutionary) approaches
  - Savla et al., 2005
  - Ma and Castanon, 2006Macharet et al., 2011
  - Macharet et al., 2012
  - IVIacriaret et al.
  - Ny et al., 2012
  - Yu and Hung, 2012Macharet et al., 2013
  - Zhang et al., 2014
  - Macharet and Compace 201/
  - Macharet and Campos, 2014
  - Váňa and Faigl, 2015
  - Isaiah and Shima, 2015





- Sampling-based approaches
  - Obermever, 2009
    - Oberlin et al., 2010
    - Macharet et al., 2016
- Convex optimization
  - (Only if the locations are far enough)
  - Goac et al., 2013
- Lower bound for the DTSP
  - Dubins Interval Problem (DIP)
  - Manyam et al., 2016
    - DIP-based inform sampling
    - Váňa and Faigl, 2017
- Lower bound for the DTSPN
  - Using Generalized DIP (GDIP)
  - Váňa and Faigl, 2018, 2020



# Planning with Dubins Vehicle – Summary

• The optimal path connecting two configurations can be found analytically.

E.g., for UAVs that usually operates in environment without obstacles.

- Dubins maneuvers can also be used in randomized-sampling based motion planners, such as RRT, in the control based sampling.
- The Dubins vehicle model can be considered in the multi-goal path planning such as surveillance, inspection or monitoring missions to periodically visits given target locations (areas).
- Dubins Touring Problem (DTP)

Given a sequence of locations, what is the shortest path visting the locations, i.e., what are the headings of the vehicle at the locations.

Dubins Traveling Salesman Problem (DTSP)

Given a set of locations, what is the shortest Dubins path that visits each location exactly once and returns to the origin location.

Dubins Orienteering Problem (DOP)

Given a set of locations, each with associated reward, what is Dubins path visiting the most rewarding locations and not exceeding the given travel budget.



- Dubins Vehicle and Dubins Planning
- Dubins Touring Problem (DTP)

**Dubins Vehicle and Dubins Planning** 

- Dubins Traveling Salesman Problem
- Dubins Traveling Salesman Problem with Neighborhoods
- Dubins Orienteering Problem
- Dubins Orienteering Problem with Neighborhoods

DTP

■ Planning in 3D – Examples and Motivations



Planning in 3D

Jan Faigl, 2023 B4M36UIR - Lecture 08: Data Collection with Dubins Vehicles

### Dubins Touring Problem - DTP

• For a sequence of the *n* waypoint locations  $P=(p_1,\ldots p_n),\ p_i\in\mathbb{R}^2$ , the **Dubins Touring Problem (DTP)** stands to determine the **optimal headings**  $T = \{\theta_1, \dots, \theta_n\}$  at the waypoints q; such that

minimize 
$$_T$$
  $\mathcal{L}(T,P) = \sum_{i=1}^{n-1} \mathcal{L}(q_i,q_{i+1}) + \mathcal{L}(q_n,q_1)$ 

subject to

$$q_i = (p_i, \theta_i), \ \theta_i \in [0, 2\pi), \ p_i \in P,$$

where  $\mathcal{L}(q_i, q_i)$  is the length of Dubins maneuver connecting  $q_i$  with  $q_i$ .

■ The DTP is a continuous optimization problem.

tours, and thus solving the DTSP.

• The term  $\mathcal{L}(q_n, q_1)$  is for possibly closed tour that can be for example requested in the TSP with Dubins vehicle (Dubins TSP - DTSP).

On the other, the DTP can also be utilized for open paths such as solutions of the OP with Dubins vehicle.

■ In some cases, it may be suitable to relax the heading at the first/last location in finding closed



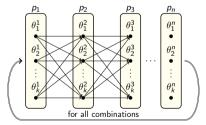
# Sampling-based Solution of the DTP

• For a closed sequence of the waypoint locations

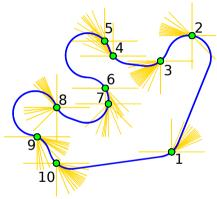
$$P=(p_1,\ldots,p_n).$$

DTP

• We can sample possible heading values at each location i into a discrete set of k headings  $\Theta^i = \{\theta^i_1, \dots, \theta^i_k\}$ , and create a graph of all possible Dubins maneuvers.



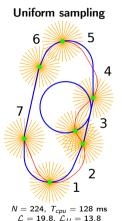
For a set of heading samples, the optimal solution can be found by a forward search of the graph in  $O(nk^3)$ .

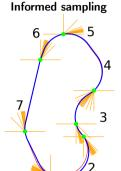


For open sequence we do not need to evalute all possible initial headings, and the complexity is  $O(nk^2)$ .

The problem is to determine the most suitable heading samples.

## Example of Heading Sampling – Uniform vs. Informed





$$N = 128, T_{cpu} = 76 \text{ ms}$$
  
 $\mathcal{L} = 14.4, \mathcal{L}_{IJ} = 14.2.$ 

- N is the total number of samples, for example 32 samples per waypoint for uniform sampling.
- \$\mathcal{L}\$ is the length of the tour (blue) and \$\mathcal{L}\_U\$ is the lower bound path (red) determined as a solution of the Dubins Interval Problem (DIP).

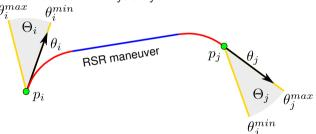


# Dubins Interval Problem (DIP)

- **Dubins Interval Problem (DIP)** is a generalization of Dubins maneuvers to the shortest path connecting two points  $p_i$  and  $p_j$ .
- In the DIP, the leaving interval  $\Theta_i$  at  $p_i$  and the arrival interval  $\Theta_j$  at  $p_j$  are consider (not a single heading value).

The optimal solution can be found analytically.

Manyam et al. (2015)



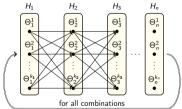
- Solution of the DIP is a tight lower bound for the DTP.
- Solution of the DIP is not a feasible solution of the DTP.

Notice, for  $\Theta_i = \Theta_i = \langle 0, 2\pi \rangle$  the optimal maneuver for DIP is a straight line segment.



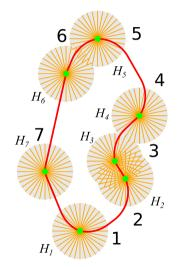
#### Lower Bound of the DTP

• For a discrete set of heading intervals  $\mathcal{H} = \{H_1, \dots, H_n\}$ , where  $H_i = \{\Theta_i^1, \Theta_i^2, \dots, \Theta_i^{k_i}\}$ , a similar graph as for the DTP can be constructed with the edge cost determined by the solution of the associated DIP.



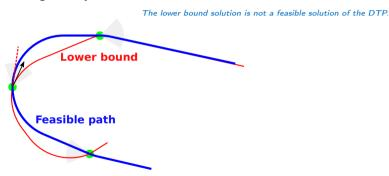
■ The forward search of the graph with dense samples provides a tight lower bound on the optimal solution cost of the DTP.

Manyam and Rathinam, 2015



#### Lower Bound and Feasible Solution of the DTP

• The arrival and departure angles may not be the same.



■ DTP solution — use any particular heading of each interval in the lower bound solution.



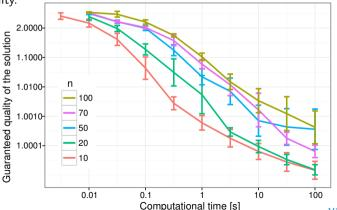
Jan Faigl, 2023 B4M36UIR – Lecture 08: Data Collection with Dubins Vehicles 21 / 69

**Dubins Vehicle and Dubins Planning** DTP Planning in 3D

# The DIP-based Sampling of Headings in the DTP

 Using heading intervals for a sequence of waypoints and a solution of the DIP, we can determine lower bound of the DTP using the forward search graph as for the DTP.

The ratio between the lower bound and feasible solution of the DTP provides an estimation of the solution quality.





22 / 69

Váňa and Faigl (2016)

Jan Faigl, 2023

# Iteratively-Refined Informed Sampling (IRIS) of Headings in the Solution of the DTP

- Iterative refinement of the heading intervals  $\mathcal{H}$  up to the angular resolution  $\epsilon_{reg}$ .
- The angular resolution is gradually increased for the most promising intervals.
- refineDTP divide the intervals of the lower bound solution.
- solveDTP solve the DTP using the heading from the refined intervals.
- It simultaneously provides feasible and lower bound solutions of the DTP.

The lower bound provides a tight estimation of the solution quality.

■ The first solution is provided very quickly — any-time algorithm.

```
Algorithm 1: Iterative Informed Sampling-based DTP Algorithm Input: P – Target locations to be visited Input: \epsilon_{reg} – Requested angular resolution
```

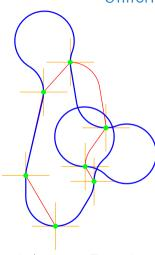
```
Input: \alpha_{req} - Requested quality of the solution Output: T - A tour visiting the targets \epsilon \leftarrow 2\pi // initial angular resolution;
```

```
\begin{array}{lll} \epsilon \leftarrow 2\pi & \text{// initial angular resolution;} \\ \mathcal{H} \leftarrow \text{createIntervals}(P, \epsilon) & \text{// initial intervals;} \\ \mathcal{L}_{L} \leftarrow 0 & \text{// init lower bound;} \\ \mathcal{L}_{U} \leftarrow \infty & \text{// init upper bound;} \\ \text{while } \epsilon > \epsilon_{req} \text{ and } \mathcal{L}_{U}/\mathcal{L}_{L} > \alpha_{req} \text{ do} \\ & \epsilon \leftarrow \epsilon/2; \\ & (\mathcal{H}, \mathcal{L}_{L}) \leftarrow \text{refineDTP}(\mathcal{P}, \epsilon, \mathcal{H}); \\ & (T, \mathcal{L}_{U}) \leftarrow \text{solveDTP}(\mathcal{P}, \mathcal{H}); \\ \end{array}
```

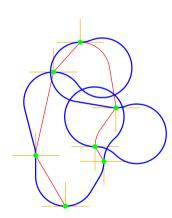
end return T;

Faigl, J., Váňa, P., Saska, M., Báča, T., and Spurný, V.: On solution of the Dubins touring problem, ECMR, 2017.



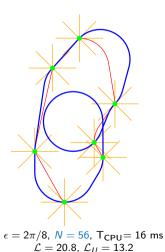


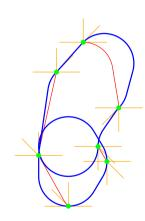
$$\epsilon = 2\pi/4$$
,  $N = 28$ ,  $T_{CPU} = 8$  ms  $\mathcal{L} = 27.9$ ,  $\mathcal{L}_{IJ} = 13.2$ 



$$\epsilon = 2\pi/4, \ N = 21, \ \mathsf{T}_{\mathsf{CPU}} = 8 \ \mathsf{ms}$$
  $\mathcal{L} = 29.9, \ \mathcal{L}_{U} = 13.2$ 

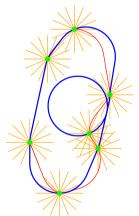




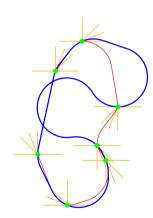


$$\epsilon = 2\pi/8, \ N = 28, \ T_{CPU} = 20 \ ms$$
  
 $\mathcal{L} = 21.0, \ \mathcal{L}_{IJ} = 13.2$ 





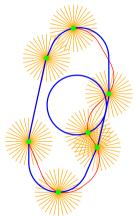
$$\epsilon = 2\pi/16$$
,  $N = 112$ ,  $T_{CPU} = 40$  ms  $\mathcal{L} = 20.3$ ,  $\mathcal{L}_{IJ} = 13.5$ 



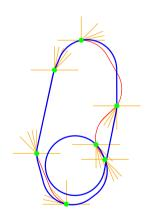
$$\epsilon = 2\pi/16$$
,  $N = 35$ , T<sub>CPU</sub>= 24 ms  $\mathcal{L} = 20.1$ ,  $\mathcal{L}_{IJ} = 13.5$ 



# Uniform vs Informed Sampling



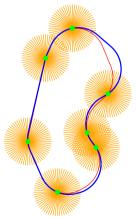
$$\epsilon = 2\pi/32, \ N = 224, \ T_{CPU} = 140 \text{ ms}$$
  
 $\mathcal{L} = 19.8, \ \mathcal{L}_{IJ} = 13.8$ 



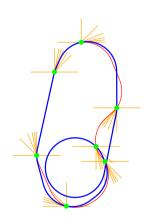
$$\epsilon = 2\pi/32, \ N = 44, \ \mathsf{T}_{\mathsf{CPU}} = 32 \ \mathsf{ms}$$
  $\mathcal{L} = 19.9, \ \mathcal{L}_{II} = 13.8$ 



24 / 69

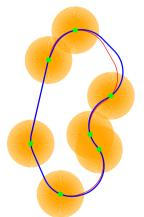


$$\epsilon = 2\pi/64, \ N = 448, \ T_{CPU} = 456 \text{ ms}$$
 $\mathcal{L} = 14.5, \ \mathcal{L}_{U} = 14.5$ 

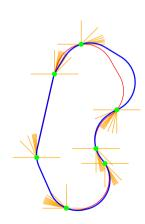


$$\epsilon = 2\pi/64, \ N = 51, \ \mathsf{T}_{\mathsf{CPU}} = 48 \ \mathsf{ms}$$
  $\mathcal{L} = 19.9, \ \mathcal{L}_{II} = 13.9$ 



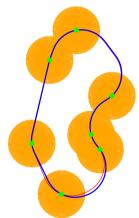


$$\epsilon = 2\pi/128$$
,  $N = 896$ ,  $T_{CPU} = 1620$  ms  $\mathcal{L} = 14.5$ ,  $\mathcal{L}_{IJ} = 14.5$ 

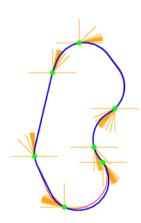


$$\epsilon = 2\pi/128, \ N = 70, \ \mathsf{T}_{\mathsf{CPU}} = 60 \ \mathsf{ms}$$
  $\mathcal{L} = 14.8, \ \mathcal{L}_{IJ} = 14.1$ 





$$\epsilon = 2\pi/256$$
,  $N = 1792$ ,  $T_{CPU} = 6784$  ms  $\mathcal{L} = 14.4$ ,  $\mathcal{L}_{IJ} = 14.3$ 



$$\epsilon = 2\pi/256, \ N = 100, \ T_{CPU} = 88 \ ms$$
  $\mathcal{L} = 14.4, \ \mathcal{L}_{U} = 14.3$ 



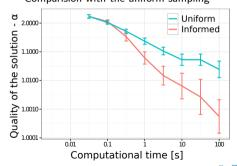
24 / 69

# Results and Comparison with Uniform Sampling

- Random instances of the DTSP with a sequence of visits to the targets determined as a solution of the Euclidean TSP.
- The waypoints placed in a squared bounding box with the side  $s=(\rho\sqrt{n})/d$  for the  $\rho=1$  and density d=0.5.

Quality of solution for increasing nØ 100 2.0000 solution 70 1.1000 -50 20 1.0100 -10 of the 1.0010 -Quality 10001 0.01 0.1 100 Computational time [s]

Comparision with the uniform sampling



- The informed sampling-based approach provides solutions up to 0.01% from the optima.
- A solution of the DTP is a fundamental building block for routing problems with Dubins vehicle.



**DTSP** 

- Dubins Vehicle and Dubins Planning
- Dubins Touring Problem (DTP)

**Dubins Vehicle and Dubins Planning** 

- Dubins Traveling Salesman Problem
- Dubins Traveling Salesman Problem with Neighborhoods

DTP

- Dubins Orienteering Problem
- Dubins Orienteering Problem with Neighborhoods
- Planning in 3D Examples and Motivations



26 / 69

Planning in 3D

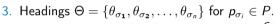
Jan Faigl, 2023 B4M36UIR - Lecture 08: Data Collection with Dubins Vehicles

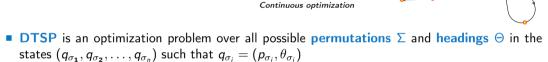
# Dubins Traveling Salesman Problem (DTSP)

- 1. Determine a closed shortest Dubins path visiting each location  $p_i \in P$  of the given set of n locations  $P = \{p_1, \dots, p_n\}$ ,  $p_i \in \mathbb{R}^2$ .
- 2. Permutation  $\Sigma = (\sigma_1, \dots, \sigma_n)$  of visits.

Sequencing part of the problem

3. Headings 
$$\Theta = \{\theta \mid \theta \in P\}$$





$$\mathsf{minimize}_{\, \Sigma, \Theta} \qquad \sum_{i=1}^{n-1} \mathcal{L}(q_{\sigma_i}, q_{\sigma_{i+1}}) + \mathcal{L}(q_{\sigma_n}, q_{\sigma_1})$$

subject to

$$q_i = (p_i, \theta_i) \ i = 1, \ldots, n,$$

where  $\mathcal{L}(q_{\sigma_i}, q_{\sigma_i})$  is the length of Dubins path between  $q_{\sigma_i}$  and  $q_{\sigma_i}$ .



Jan Faigl, 2023

# Decoupled Solution of the DTSP – Alternating Algorithm

Alternating Algorithm (AA) provides a solution of the DTSP for an even number of targets n.

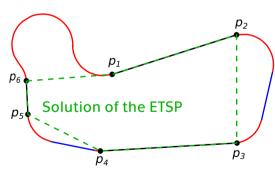
Savla, K., Frazzoli, E., Bullo, F.: On the point-to-point and traveling salesperson problems for Dubins'vehicle,

- 1. Solve the related Euclidean TSP.

  Relaxed motion constraints.
- 2. Establish headings for even edges using straight line segments.
- Determine optimal maneuvers for odd edges using the analytical form for Dubins maneuvers.

Headings are known.

IEE American Control Conference, 2005.



Courtesy of P. Váňa



28 / 69

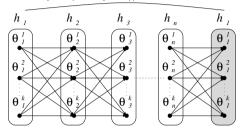
# DTSP with the Given Sequence of the Visits to the Targets

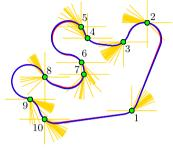
- If the sequence of visits  $\Sigma$  to the target locations P is given, the planning problem is to determine the optimal vehicle heading at each location  $p_i \in P$ , and the problem becomes the Dubins Touring Problem (DTP).
- Let for each location  $g_i \in G$  sample possible heading to k values, i.e., for each  $g_i$  the set of headings be  $h_i = \{\theta_1^1, \dots, \theta_1^k\}$ .
- Since  $\Sigma$  is given, we can construct a graph connecting two consecutive locations in the sequence by all possible headings.
- For such a graph and particular headings  $\{h_1, \ldots, h_n\}$ , we can find an optimal headings and thus, the optimal solution of the DTP.



### DTSP as a Solution of the DTP

The first layer is duplicated layer to support the forward search method





- The edge cost corresponds to the length of Dubins maneuver.
- Better solution of the DTP can be found for more samples, which will also improve the DTSP but only for the given sequence.

Two questions arise for a practical solution of the DTP.

How to sample the headings? More samples makes finding solution more demanding.

We need to sample the headings in a "smart" way, i.e., guided sampling using lower bound of the DTP?

What is the solution quality? Is there a tight lower bound?

Yes, the lower bound can be computed as a solution of the Dubins Interval Problem (DIP)



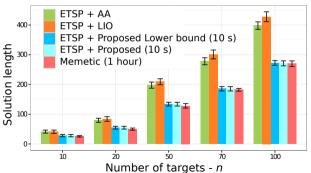
#### DTP Solver in Solution of the DTSP

The solution of the DTP can be used to solve DTSP for the given sequence of the waypoints.

E.g., determined as a solution of the Euclidean TSP as in the Alternating Algorithm.

 Comparision with the Alternating Algorithm (AA), Local Iterative Optimization (LIO), and Memetic algorithm.

AA - Savla et al., 2005, LIO - Váña & Faigl, 2015, Memetic - Zhang et al. 2014





#### DTSP - Sampling-based Approach

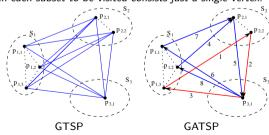
 Sampled heading values can be directly utilized to find the sequence as a solution of the Generalized Traveling Salesman Problem (GTSP).

Notice that for Dubins vehicle, it is the Generalized Asymmetric TSP (GATSP).

The problem is to determine a shortest tour in a graph that visits all specified subsets of the graph's vertices.

The TSP is a special case of the GTSP when each subset to be visited consists just a single vertex.

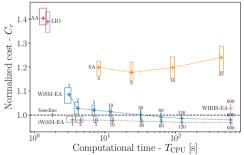
- GATSP → ATSP;
- Noon and Bean (1991)
- ATSP can be solved by LKH;
- ATSP → TSP, which can be solved optimally, e.g., by Concorde.



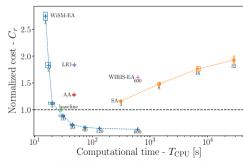


## DTSP - Evolutionary Approach with Surrogate Model

- Use standard genetic operators with tournament selection and OX1 crossover method.
- The population is evaluated using learned surrogate model based on multi-layer perceptron.
- The surrogate model estimates solution cost of candidate sequences (instances of the DTP).
- Massive speedup of the evaluation yields improved solutions and scalability.



Instances with low density d and n = 100 target locations



Instances with high density d and n = 500 target locations

Drchal, J., Váňa, P., and Faigl, J.: WiSM: Windowing Surrogate Model for Evaluation of Curvature-Constrained Tours with Dubins vehicle, IEEE Transactions on Cybernetics, 52(2):1302–1311, 2022.



33 / 69

## Outline

**DTSPN** 

- Dubins Vehicle and Dubins Planning
- Dubins Touring Problem (DTP)

**Dubins Vehicle and Dubins Planning** 

- Dubins Traveling Salesman Problem
- Dubins Traveling Salesman Problem with Neighborhoods
- Dubins Orienteering Problem
- Dubins Orienteering Problem with Neighborhoods

DTP

■ Planning in 3D – Examples and Motivations



34 / 69

Planning in 3D

Jan Faigl, 2023 B4M36UIR – Lecture 08: Data Collection with Dubins Vehicles

# Dubins Traveling Salesman Problem with Neighborhoods

- In surveillance planning, it may be required to visit a set of target regions  $\mathbf{G} = \{R_1, \dots, R_n\}$  by Dubins vehicle.
- Then, for each target region  $R_i$ , we have to determine a particular point of the visit  $p_i \in R_i$  and DTSP becomes the **Dubins Traveling Salesman Problem with Neighborhoods (DTSPN)**.

In addition to  $\Sigma$  and headings  $\Theta$ , waypoint locations P have to be determined.

■ DTSPN is an optimization problem over all permutations  $\Sigma$ , headings  $\Theta = \{\theta_{\sigma_1}, \dots, \theta_{\sigma_n}\}$  and points  $P = (p_{\sigma_1}, \dots, p_{\sigma_n})$  for the states  $(q_{\sigma_1}, \dots, q_{\sigma_n})$  such that  $q_{\sigma_i} = (p_{\sigma_i}, \theta_{\sigma_i})$  and  $p_{\sigma_i} \in R_{\sigma_i}$ :

$$\mathsf{minimize}\,_{\Sigma,\Theta,P}\qquad \sum_{i=1}^{n-1}\mathcal{L}(q_{\sigma_i},q_{\sigma_{i+1}}) + \mathcal{L}(q_{\sigma_n},q_{\sigma_1})$$

subject to

$$q_i = (p_i, \theta_i), p_i \in R_i \ i = 1, \ldots, n$$

•  $\mathcal{L}(q_{\sigma_i}, q_{\sigma_j})$  is the length of the shortest possible Dubins maneuver connecting the states  $q_{\sigma_i}$  and  $q_{\sigma_i}$ .

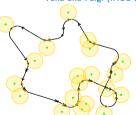


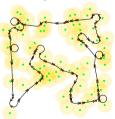
### DTSPN - Approches and Examples of Solution

- Decoupled approach for which a sequence of visits to the regions can be found as a solution of the ETSP(N).
- Sampling-based approach and formulation as the GATSP.
- Clusters of sampled waypoint locations each with sampled possible heading values.
- Decoupled solution of the sequence of visits and sampling waypoint locations and sampling heading angles
  for each such location sample.
- Soft-computing techniques such as memetic algorithms.
- Unsupervised learning techniques.

Váňa and Faigl (IROS 2015), Faigl and Váňa (ICANN 2016, IJCNN 2017)





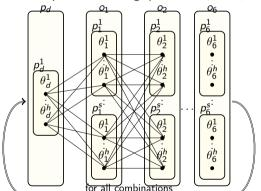


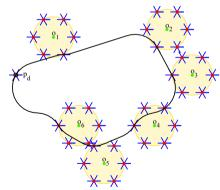
 Similarly to the lower bound of the DTSP based on the <u>Dubins Interval Problem</u> (DIP) a lower bound for the DTSPN can be computed using the <u>Generalized DIP</u> (GDIP).



#### DTSPN - Decoupled Sampling-based Approach

- 1. Determine a sequence of visits to the n target regions as the solution of the ETSP.
- 2. Sample possible waypoint locations and for each such a location sample possible heading values, e.g., s locations per each region and h heading per each location.
- 3. Construct a search graph and determine a solution in  $O(n(sh)^3)$ .
- 4. An example of the search graph for n = 6, s = 6, and h = 6.







Dubins Touring Region Problem (DTRP)

# DTSPN - Decoupled with Local Iterative Optimization (LIO)

- Instead of sampling into a discrete set of waypoint locations each with sampled possible headings, we can perform local optimization, e.g., hill-climbing technique.
- At each waypoint location  $p_i$ , the heading can be  $\theta_i \in [0, 2\pi)$ .
- A waypoint location  $p_i$  can be parametrized as a point on the bounday of the respective region  $R_i$ , i.e., as a parameter  $\alpha \in [0,1)$  measuring a normalized distance on the boundary of  $R_i$ .
- The multi-variable optimization is treated independenly for each particular variable  $\theta_i$  and  $\alpha_i$  iteratively.

```
Algorithm 2: Local Iterative Optimization (LIO) for
the DTSPN
Data: Input sequence of the goal regions
         \boldsymbol{G} = (R_{\sigma_1}, \dots, R_{\sigma_n}), for the permutation \Sigma
Result: Waypoints (q_{\sigma_1}, \ldots, q_n), q_i = (p_i, \theta_i),
           p_i \in \delta R_i
initialization() // random assignment of a_i \in \delta R_i:
while global solution is improving do
     for every R_i \in \mathbf{G} do
          \theta_i := \text{optimizeHeadingLocally}(\theta_i);
          \alpha_i := \text{optimizePositionLocally}(\alpha_i);
          q_i := \mathsf{checkLocalMinima}(\alpha_i, \theta_i):
    end
```

Váňa, P. and Faigl, J.: On the Dubins Traveling Salesman Problem with Neighborhoods, IROS, 2015, pp. 4029-4034.

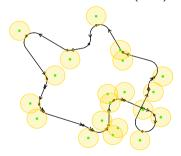
end

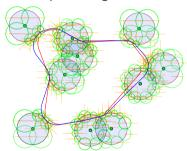


Jan Faigl, 2023

# Lower Bound for the DTSP with Neighborhoods Generalized Dubins Interval Problem

- In the DTSPN, we need to determine the headings and also the waypoint locations.
- The Dubins Interval Problem (DIP) is not sufficient to provide tight lower bound.





■ Generalized Dubins Interval Problem (GDIP) can be utilized for the DTSPN similarly as the DIP for the DTSP.

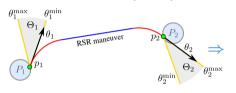
Váňa, P. and Faigl, J.: Optimal Solution of the Generalized Dubins Interval Problem, RSS 2018, best student paper finalist.

DTSPN Dubins Vehicle and Dubins Planning Planning in 3D

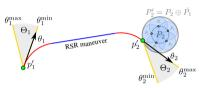
Generalized Dubins Interval Problem (GDIP)

• Determine the shortest Dubins maneuver connecting  $P_i$  and  $P_j$  given the angle intervals  $\theta_i \in$  $[\theta_i^{min}, \theta_i^{max}]$  and  $\theta_j \in [\theta_i^{min}, \theta_i^{max}]$ .

#### Full problem (GDIP)



#### One-side version (OS-GDIP)



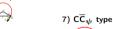
Optimal solution – Closed-form expressions for (1–6) and convex optimization (7).







6)  $C\overline{C}_{\imath l}$ , C type





Average	computational	time
/ tvci age	computational	CITTIC

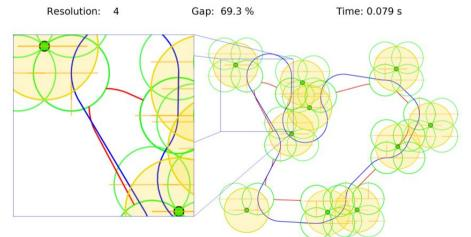
Average computational time			
Problem	Time $[\mu s]$	Ratio	
Dubins maneuver	0.4	1.0	
DIP	1.1	3.0	
GDIP	5.4	14.5	

https://github.com/comrob/gdip

Váňa, P. and Faigl, J.: Optimal Solution of the Generalized Dubins Interval Problem Finding the Shortest Curvature-constrained Path Through a Set of Regions, Autonomous Robots, 44(7):1359-1376, 2020.



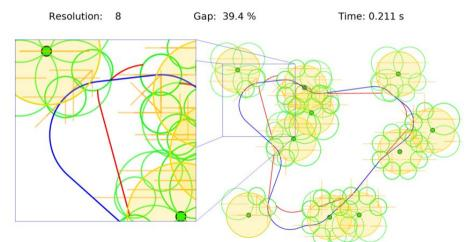
Iterative refinement of the neighborhood samples and heading samples.





Jan Faigl, 2023

Iterative refinement of the neighborhood samples and heading samples.



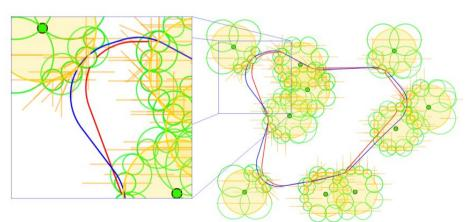


42 / 69

Jan Faigl, 2023

Iterative refinement of the neighborhood samples and heading samples.

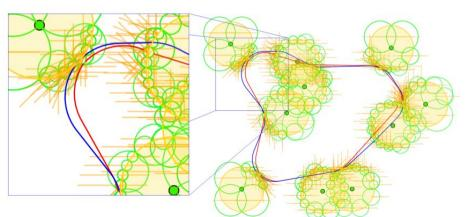
Resolution: 16 Gap: 19.9 % Time: 0.552 s





Iterative refinement of the neighborhood samples and heading samples.

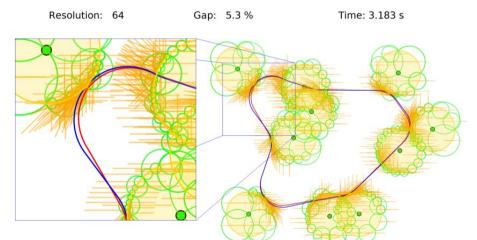
Resolution: 32 Gap: 10.7 % Time: 1.292 s





44 / 69

Iterative refinement of the neighborhood samples and heading samples.

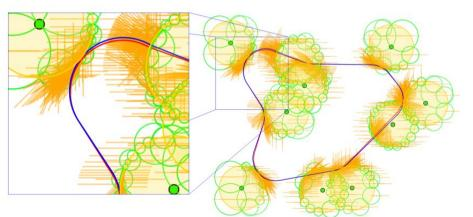




45 / 69

Iterative refinement of the neighborhood samples and heading samples.

Resolution: 128 Gap: 2.6 % Time: 8.994 s

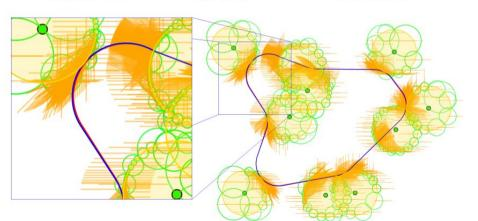




Jan Faigl, 2023 B4M36UIR – Lecture 08: Data Collection with Dubins Vehicles

Iterative refinement of the neighborhood samples and heading samples.

Resolution: 256 Gap: 1.3 % Time: 33.474 s

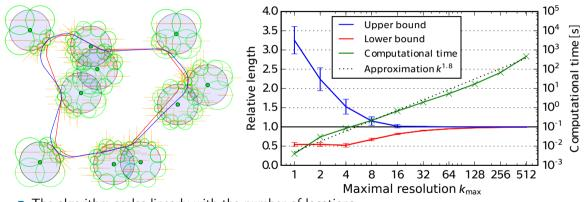




B4M36UIR - Lecture 08: Data Collection with Dubins Vehicles

# DTSPN – Convergence to the Optimal Solution

• For a given sequence of visits to the target regions (locations).



- The algorithm scales linearly with the number of locations.
- Complexity of the algorithm is approximately  $\mathcal{O}(nk^{1.8})$ .

https://github.com/comrob/gdip



O d ciiii

DOP

- Dubins Vehicle and Dubins Planning
- Dubins Touring Problem (DTP)

**Dubins Vehicle and Dubins Planning** 

- Dubins Traveling Salesman Problem
- Dubins Traveling Salesman Problem with Neighborhoods

DTP

- Dubins Orienteering Problem
- Dubins Orienteering Problem with Neighborhoods
- Planning in 3D Examples and Motivations

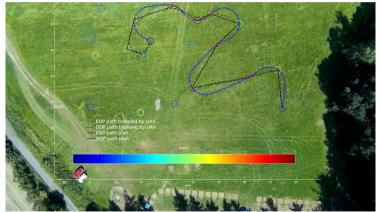


Planning in 3D

Jan Faigl, 2023 B4M36UIR – Lecture 08: Data Collection with Dubins Vehicles 49 / 69

#### Data Collection / Surveillance Planning with Travel Budget

- Visit the most important targets because of limited travel budget.
- The problem can be formulated as the Orienteering Problem with Dubins vehicle, a.k.a. Dubins Orienteering Problem (DOP).
  Robert Pěnička, Jan Faigl, Petr Váňa and Martin Saska, RA-L 2017.







### **Dubins Orienteering Problem**

- Curvature-constrained data collection path respecting the Dubins vehicle model with the minimal turning radius  $\rho$  and constant forward velocity  $\nu$ .
- The path is a sequence of waypoints  $q_i \in SE(2)$ ,  $q_i = (s_i, \theta_i)$ ,  $s_i \in \mathbb{R}^2$ ,  $\theta_i \in \mathbb{S}^1$ .
- In addition to  $S_k$ , k,  $\Sigma$  (OP) determine headings

$$\Theta = (\theta_{\sigma_1}, \dots, \theta_{\sigma_k})$$
 such that

$$1112\times11112\times K, S_k, \Sigma$$

$$\mathsf{maximize}_{k,S_k,\Sigma} \qquad R = \sum_{i=1}^m r_{\sigma_i}$$

subject to

$$\begin{split} &\sum_{i=2} \mathcal{L}(q_{\sigma_{i-1}}, q_{\sigma_{i}}) \leq \mathsf{T}_{\mathsf{max}}, \\ &q_{\sigma_{i}} = (s_{\sigma_{i}}, \theta_{\sigma_{i}}), s_{\sigma_{i}} \in \mathcal{S}, \theta_{\sigma_{i}} \in \mathbb{S}^{1} \\ &s_{\sigma_{1}} = s_{1}, s_{\sigma_{k}} = s_{n} \end{split}$$

The problem combines discrete combinatorial optimization (OP) with the continuous optimization for determining the vehicle headings.



## Variable Neighborhood Search (VNS)

 Variable Neighborhood Search (VNS) is a general metaheuristic for combinatorial optimization (routing problems).

Hansen, P. and Mladenović, N. (2001): Variable neighborhood search: Principles and applications. European Journal of Operational Research.

- The VNS is based on shake and local search procedures.
  - Shake procedure aims to escape from local optima by changing the solution within the neighborhoods  $N_{1,...,k_{max}}$ .

    The neighborhoods are particular operators.
  - Local search procedure searches fully specific neighborhoods of the solution using  $I_{max}$  predefined operators.



52 / 69

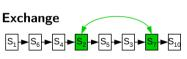
# Variable Neighborhood Search (VNS) for the DOP

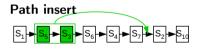
• The solution is the first k locations of the sequence of all target locations satisfying  $T_{max}$ .

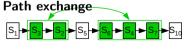
Sevkli Z., Sevilgen F.E.: Variable Neighborhood Search for the Orienteering Problem. SCIS. 2006.

- It is an improving heuristics, i.e., an initial solution has to be provided.
- A set of predefined neighborhoods are explored to find a better solution.
- Shake explores the configuration space and escape from a local minima using
  - Insert moves one random element:
  - Exchange exchanges two random elements.
- Local Search optimizes the solution using
  - Path insert moves a random sub-sequence;
  - Path exchange exchanges two random sub-sequences.
- Randomized VNS examines only *n*<sup>2</sup> changes in the *Local Search* procedure in each iteration.











53 / 69

#### Evolution of the VNS Solution to the DOP

Initial solution



$$T_{CPU} = 10.9 \text{ s},$$
  
 $\mathcal{L} = 79.6, R = 960$ 

(4th improvement)

4710th iteration

 $T_{CPU} = 144.8 \text{ s},$ 

$$L_{CPU} = 144.8 \text{ s},$$
  
 $L = 79.7, R = 990$ 

4790th iteration (12th improvement)



 $T_{CPU} = 147.3 \text{ s},$  $\mathcal{L} = 79.3, R = 1008$ 

5560th iteration (16th improvement)



 $T_{CPU} = 170.0 \text{ s},$  $\mathcal{L} = 79.1, R = 1050$ 



Jan Faigl, 2023

Dubins Vehicle and Dubins Planning DOP Planning in 3D

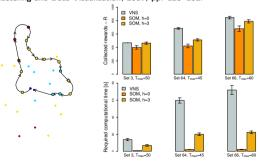
#### Possible Solutions of the Dubins Orienteering Problem

Solve the Euclidean OP (EOP) and then determine Dubins path.

The final path may exceed the budget and the vehicle can miss the locations because of motion control.

- Directly solve the **Dubins Orienteering Problem (DOP) such as** 
  - Sample possible heading values and use Variable Neighborhood Search (VNS): Pěnička, R., Faigl, J., Váňa, P., and Saska, M.: Dubins Orienteering Problem, IEEE Robotics and Automation Letters. 2(2):1210-1217. 2017.
  - Unsupervised learning based on Self-Organizing Maps (SOM); Faigl. J.: Self-organizing map for orienteering problem with dubins vehicle, Advances in Self-Organizing Maps, Learning Vector Quantization, Clustering and Data Visualization, 2017, pp. 125-132.







The VNS-based approach provides better solutions than the SOM-based solution, but it tends to be more demanding. Jan Faigl, 2023

B4M36UIR - Lecture 08: Data Collection with Dubins Vehicles 55 / 69

- Dubins Vehicle and Dubins Planning
- Dubins Touring Problem (DTP)

**Dubins Vehicle and Dubins Planning** 

- Dubins Traveling Salesman Problem
- Dubins Traveling Salesman Problem with Neighborhoods
- Dubins Orienteering Problem
- Dubins Orienteering Problem with Neighborhoods

DTP

■ Planning in 3D – Examples and Motivations



56 / 69

Planning in 3D

DOPN

B4M36UIR - Lecture 08: Data Collection with Dubins Vehicles Jan Faigl, 2023

#### Dubins Orienteering Problem with Neighborhoods

- Curvature-constrained path respecting the Dubins vehicle model.
- Each waypoint consists of location  $p \in \mathbb{R}^2$  and the heading  $\theta \in \mathbb{S}^1$ .
- In addition to  $S_k$ , k,  $\Sigma$  determine locations

$$P_k = (p_{\sigma_1}, \dots, p_{\sigma_k})$$
 and headings  $\Theta = (\theta_{\sigma_1}, \dots, \theta_{\sigma_k})$  such that

$$\mathsf{maximize}_{k,S_k,\Sigma} \qquad R = \sum_{i=1}^{\kappa} r_{\sigma_i}$$

subject to

$$egin{aligned} \sum_{i=2}^{\kappa} \mathcal{L}(q_{\sigma_{i-1}}, q_{\sigma_i}) &\leq \mathsf{T}_{\mathsf{max}}, \ q_{\sigma_i} &= (p_{\sigma_i}, heta_{\sigma_i}), p_{\sigma_i} \in \mathbb{R}^2, heta_{\sigma_i} \in \mathcal{S}^1 \ ||p_{\sigma_i}, s_{\sigma_i}|| &\leq \delta, s_{\sigma_i} \in \mathcal{S}_k \ p_{\sigma_1} &= s_1, p_{\sigma_k} = s_n \end{aligned}$$

We need to solve the continuous optimization for determining the vehicle heading at each waypoint and the waypoint locations  $P_k = \{p_{\sigma_1}, \dots, p_{\sigma_k}\}, p_{\sigma_i} \in \mathbb{R}^2$ .



## Variable Neighborhoods Search (VNS) for the DOPN

```
Algorithm 3: VNS based method for the DOPN
Input : S – Set of the target locations
Input: T<sub>max</sub> - Maximal allowed budget
Input: o - Initial number of position waypoints for each target
Input: m – Initial number of heading values for each waypoints
Input: r_i - Local waypoint improvement ratio
Input: Imax - Maximal neighborhood number
Output: P - Found data collecting path
S_r \leftarrow \text{getReachableLocations}(S, T_{max})
P \leftarrow \text{createInitialPath}(S_r, T_{\text{max}})
                                                                          // greedy
while Stopping condition is not met do
    / ← 1
    while l \leq l_{max} do
         P' \leftarrow \text{shake}(P, I)
         P'' \leftarrow \text{localSearch}(P', I, r_i)
        if \mathcal{L}_d(P'') \leq T_{max} and
        [R(P'') > R(P)] or [R(P'') == (P)] and
          \mathcal{L}_d(P'') < \mathcal{L}_d(P)\mathcal{L}_d(P'')]] then
             / ← 1
        else
          I \quad I \leftarrow I + 1
        end
```

The particular *I* for the individual operators of the **shake** procedure are:

- Waypoint Shake (I = 1);
- **Path Move** (*l* = 2);
- Path Exchange (l = 3).

The **local search** procedure consists of three operators and the particular *I* for the individual operators of the **local search** procedure are:

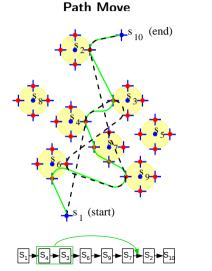
- Waypoint Improvement (*l* = 1);
- One Point Move (l=2);
- One Point Exchange (1 = 3).

Pěnička, R., Faigl, J., Saska, M., and Váňa, P.: Data collection planning with non-zero sensing distance for a budget and curvature constrained unmanned aerial vehicle, Autonomous Robots, 43(8):1937–1956, 2019.

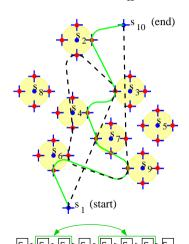


**Dubins Vehicle and Dubins Planning** DTP DOPN Planning in 3D

#### VNS for DOPN – Example of the Shake Operators



#### Path Exchange





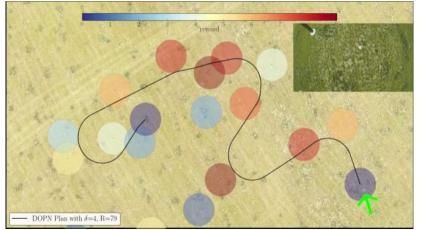
59 / 69

Jan Faigl, 2023 B4M36UIR - Lecture 08: Data Collection with Dubins Vehicles **Dubins Vehicle and Dubins Planning** DTP DOPN Planning in 3D

#### DOPN - Example of Solution and Practical Deployment

VNS-based solution of the DOPN

Pěnička, R., Faigl, J., Váňa, P., and Saska, M.: Dubins Orienteering Problem with Neighborhoods, International Conference on Unmanned Aircraft Systems (ICUAS), 2017, pp. 1555-1562.







- Dubins Vehicle and Dubins Planning
- Dubins Touring Problem (DTP)

**Dubins Vehicle and Dubins Planning** 

- Dubins Traveling Salesman Problem
- Dubins Traveling Salesman Problem with Neighborhoods
- Dubins Orienteering Problem
- Dubins Orienteering Problem with Neighborhoods

DTP

Planning in 3D – Examples and Motivations



61 / 69

Planning in 3D

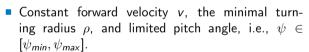
Jan Faigl, 2023 B4M36UIR – Lecture 08: Data Collection with Dubins Vehicles

### 3D Data Collection Planning with Dubins Airplane Model

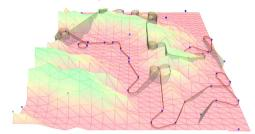
■ **Dubins Airplane model** describes the vehicle state  $q = (p, \theta, \psi), p \in \mathbb{R}^3$  and  $\theta, \psi \in \mathbb{S}^1$  as

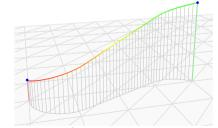
$$\begin{bmatrix} \dot{x} \\ \dot{y} \\ \dot{z} \\ \dot{\theta} \end{bmatrix} = v \begin{bmatrix} \cos\theta \cdot \cos\psi \\ \sin\theta \cdot \cos\psi \\ \sin\psi \\ u_{\theta} \cdot \rho^{-1} \end{bmatrix}.$$

H. Chitsaz and S. M. LaValle: *Time-optimal paths for a Dubins airplane*, IEEE Conference on Decision and Control, 2007, pp. 2379–2384.



- $u_{\theta}$  controls the vehicle heading,  $|u_{\theta}| \leq 1$ , and v is the forward velocity.
- Generation of the 3D trajectory is based on the 2D Dubins maneuver.
- If altitude changes are too high, additional helix segments are inserted.



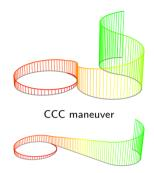




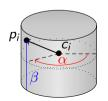
Jan Faigl, 2023

#### The DTSPN in 3D

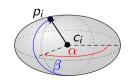
- Using the same principles as for the DTSPN in 2D, we can generalize the approaches for 3D planning using the Dubins Airplane model instead of simple Dubins vehicle.
- The regions can be generalized to 3D and the problem can be addressed by decoupled or sampling-based approaches, i.e., using GATSP formulation.
- In the case of LIO, we need a parametrization of the possible waypoint location, such as point on the object boundary.





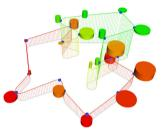








#### Solutions of the 3D-DTSPN



Algorithm 4: LIO-based Solver for 3D-DTSPN

Data: Regions R

Result: Solution represented by Q and  $\Sigma$ 

 $\Sigma \leftarrow \text{getInitialSequence}(\mathcal{R});$  $\mathcal{Q} \leftarrow \text{getInitialSolution}(\mathcal{R}, \Sigma);$ 

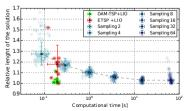
while terminal condition do  $Q \leftarrow \text{optimizeHeadings}(Q, \mathcal{R}, \Sigma);$ 

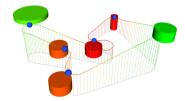
 $Q \leftarrow \text{optimizeAlpha}(Q, \mathcal{R}, \Sigma);$  $Q \leftarrow \text{optimizeBeta}(Q, \mathcal{R}, \Sigma);$ 

end

return  $Q, \Sigma$ ;

Solutions based on LIO (ETSP+LIO), TSP with the travel cost according to Dubins Airplane Model (DAM-TSP+LIO), and sampling-based approach with transformation of the GTSP to the ATSP solved by LKH.



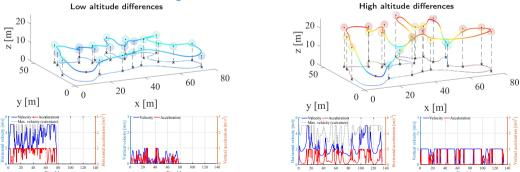


Váňa, P., Faigl, J., Sláma, J., and Pěnička, R.: Data collection planning with Dubins airplane model and limited travel budget European Conference on Mobile Robots (ECMR), 2017.



#### 3D Surveillance Planning

- Parametrization of smooth 3D multi-goal trajectory as a sequence of Bézier curves.
- Unsupervised learning for the TSPN can be generalized for such trajectories.
- During the solution of the sequencing part of the problem, we can determine a velocity profile along the curve and compute the so-called *Travel Time Estimation* (TTE).
- Bézier curves better fit the limits of the multi-rotor UAVs that are limited by the maximal accelerations and velocities rather than minimal turning radius as for Dubins vehicle.




Faigl, J. and Váňa, P.: Surveillance Planning With Bézier Curves, IEEE Robotics and Automation Letters, 3(2):750-757, 2018


Low altitude differences saturate horizontal velocity while high altitudes changes saturate vertical velocity.



# Multi-Vehicle Multi-Goal Planning with Limited Travel Budget – Curvature-Constrained Team Orienteering Problem (with Neighborhoods)


- Operational time of multi-rotor aerial vehicles is limited and only a subset of locations can be visited.
- Planning multi-goal trajectories as a sequence of Bézier curves.



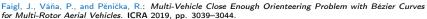


Orienteering Problem with Rézier curves: Non-crossing field experiment with 3 multi-rotor drones

- Targets are missed in a case of colliding trajectories, because of local collision avoidance and optimal trajectory following.
- There is a practical need to include coordination in multi-vehicle multi-goal trajectory planning.







# Summary of the Lecture



#### Summary

- Data collection planning with curvature-constrained paths/trajectories
  - The Traveling Salesman Problem (TSP) and Orienteering Problem (OP) with Dubins Vehicle, i.e., DTSP and DOP.
  - It is a combination of the combinatorial and continuous (determining optimal headings) optimization.
  - The continuous part can be solved using **Dubins Touring Problem** (DTP).
  - Using a solution of the <u>Dubins Interval Problem</u> (<u>DIP</u>) we can establish tight lower bound of the DTP and DTSP with a particular sequence of visits.
  - The problems can be further extended to DTSP with Neighborhoods (DTSPN) and OP with Neighborhoods (DOPN), and its Close Enough variants.
- The key ideas of the presented problems and approaches are as follows.
  - Consider proper assumptions that fits the original problem being solved.
    - Suitability of the vehicle model, requirements on the solution quality, and benefit of optimal or computationally demanding solutions.
  - Employing lower bound based on "a bit different problem" such as the DIP and GDIP, to find high quality solutions, even using decoupled approaches.
  - Challenging problems with continuous optimization can be addressed by decoupled and sampling-based approaches.
    - Be aware that the optimal solutions found for discretized problems, e.g., using ILP or combinatorial solvers, are not optimal solutions of the original (continuous) problem!



### Topics Discussed

- Dubins vehicles and planning Dubins maneuvers
- Dubins Interval Problem (DIP)

(Lower bound estimation to the DTP, DTSP)

- Dubins Touring Problem (DTP)
- Dubins Traveling Salesman Problem (DTSP) and Dubins Traveling Salesman with Neighborhoods (DTSPN)
  - Decoupled approaches Alternating Algorithm
  - Sampling-based approaches GATSP
- Generalized Dubins Interval Problem (GDIP)

(Lower bound estimation to the DTSPN)

- Dubins Orienteering Problem (OP) and Dubins Orienteering Problem with Neighborhoods (DOPN)
- Data collection and surveillance planning in 3D
- Next: Sampling-based motion planning

