Curvature-Constrained Data Collection Planning Dubins Traveling Salesman Problem with Neighborhoods (DTSPN) and Dubins Orienteering Problem with Neighborhoods (DOPN)

Jan Faigl

Department of Computer Science

Faculty of Electrical Engineering Czech Technical University in Prague

Lecture 07

B4M36UIR – Artificial Intelligence in Robotics



Overview of the Lecture

- Part 1 Curvature-Constrained Data Collection Planning
 - Dubins Vehicle and Dubins Planning
 - Dubins Touring Problem (DTP)
 - Dubins Traveling Salesman Problem
 - Dubins Traveling Salesman Problem with Neighborhoods
 - Dubins Orienteering Problem
 - Dubins Orienteering Problem with Neighborhoods
 - Planning in 3D Examples and Motivations

Part I

Part 1 – Curvature-Constrained Data Collection Planning




Outline

- Dubins Vehicle and Dubins Planning
- Dubins Touring Problem (DTP)
- Dubins Traveling Salesman Problem
- Dubins Traveling Salesman Problem with Neighborhoods
- Dubins Orienteering Problem
- Dubins Orienteering Problem with Neighborhoods
- Planning in 3D Examples and Motivations



Motivation - Surveillance Missions with Aerial Vehicles

Provide curvature-constrained path to collect the most valuable measurements with shortest possible path/time or under limited travel budget.



- Formulated as routing problems with Dubins vehicle
 - Dubins Traveling Salesman Problem with Neighborhoods
 - Dubins Orienteering Problem with Neighborhoods

Jan Faigl, 2020

B4M36UIR - Lecture 07: Data Collection with Dubins Vehicles



Planning in 3D

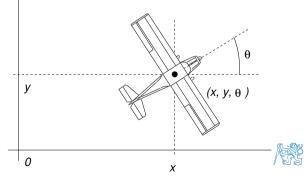
Dubins Vehicle

- Non-holonomic vehicle such as car-like or aircraft can be modeled as the Dubins vehicle:
 - Constant forward velocity;
 - Limited minimal turning radius ρ;
 - Vehicle state is represented by a triplet $q = (x, y, \theta)$, where
 - Position is $(x, y) \in \mathbb{R}^2$, vehicle heading is $\theta \in \mathbb{S}^2$, and thus $q \in SE(2)$.

The vehicle motion can be described by the equation $\label{eq:canonical}$

$$\left[\begin{array}{c} \dot{x} \\ \dot{y} \\ \dot{\theta} \end{array} \right] = v \left[\begin{array}{c} \cos \theta \\ \sin \theta \\ \frac{u}{\rho} \end{array} \right], \quad |u| \leq 1,$$

where u is the control input.



Optimal Maneuvers for Dubins Vehicle

- For two states $q_1 \in SE(2)$ and $q_2 \in SE(2)$ in the environment without obstacles $\mathcal{W} = \mathbb{R}^2$, the optimal path connecting q_1 with q_2 can be characterized as one of two main types
 - CCC type: LRL, RLR;
 - **CSC** type: LSL, LSR, RSL, RSR;

where S - straight line arc, C - circular arc oriented to left (L) or right (R).

L. E. Dubins (1957) – American Journal of Mathematics

- The optimal paths are called Dubins maneuvers.
 - Constant velocity: v(t) = v and turning radius ρ .
 - Six types of trajectories connecting any configuration in SE(2). (Without obstacles)
 - The control u is according to C and S type one of three possible values $u \in \{-1, 0, 1\}$.



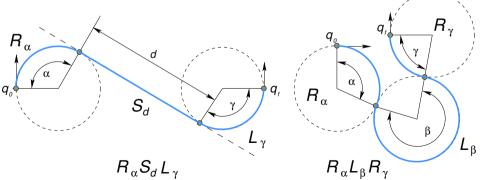
Parametrization of Dubins Maneuvers

Parametrization of each trajectory phase:

 $\{L_{\alpha}R_{\beta}L_{\gamma}, R_{\alpha}L_{\beta}R_{\gamma}, L_{\alpha}S_{d}L_{\gamma}, L_{\alpha}S_{d}R_{\gamma}, R_{\alpha}S_{d}L_{\gamma}, R_{\alpha}S_{d}R_{\gamma}\}$

for $\alpha \in [0, 2\pi)$, $\beta \in (\pi, 2\pi)$, $d \geq 0$. R_{α} d

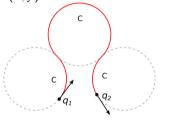
Notice the prescribed orientation at q_0 and q_f .

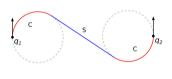


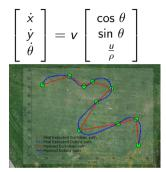


Multi-goal Dubins Path

- Minimal turning radius ρ and constant forward velocity v.
- State of the Dubins vehicle is $q = (x, y, \theta)$, $q \in SE(2)$, $(x, y) \in \mathbb{R}^2$ and $\theta \in \mathbb{S}^1$.







Smooth Dubins path connecting a sequence of locations is also suitable for multirotor aerial vehicle.

- Optimal path connecting $q_1 \in SE(2)$ and $q_2 \in SE(2)$ consists only of straight line arcs and arcs with the maximal curvature, i.e., two types of maneuvers CCC and CSC and the solution can be found analytically. (Dubins, 1957)
- In multi-goal Dubins path planning, we need to solve the underlying TSP.

<u>A</u>Ż

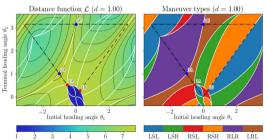
Difficulty of Dubins Vehicle in the Solution of the TSP


Can be computed in less than 0.5 µs

For the minimal turning radius ρ , the optimal path connecting $q_1 \in SE(2)$ and $q_2 \in SE(2)$ can be found analytically.

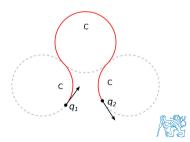
L. E. Dubins (1957) - American Journal of Mathematics

- Two types of optimal Dubins maneuvers: CSC and CCC.
- The length of the optimal maneuver \mathcal{L} has a closed-form solution.
 - It is piecewise-continuous function;
 - (continuous for $||(p_1, p_2)|| > 4\rho$).









10 / 69

Dubins Traveling Salesman Problem (DTSP)

- Determine (closed) shortest Dubins path visiting each $\boldsymbol{p}_i \in \mathbb{R}^2$ of the given set of *n* locations $P = \{\mathbf{p}_1, \dots, \mathbf{p}_n\}$.
- 1. Permutation $\Sigma = (\sigma_1, \ldots, \sigma_n)$ of visits (sequencing). Combinatorial optimization
- 2. Headings $\Theta = \{\theta_{\sigma_1}, \theta_{\sigma_2}, \dots, \theta_{\sigma_n}\}, \theta_i \in [0, 2\pi), \text{ for } \boldsymbol{p}_{\sigma_i} \in P.$ Continuous optimization
- DTSP is an optimization problem over all possible sequences Σ and headings Θ at the states $(\boldsymbol{q}_{\sigma_1}, \boldsymbol{q}_{\sigma_2}, \dots, \boldsymbol{q}_{\sigma_n})$ such that $\boldsymbol{q}_{\sigma_i} = (\boldsymbol{p}_{\sigma_i}, \theta_{\sigma_i}), \ \boldsymbol{p}_{\sigma_i} \in P$

minimize $\Sigma_{,\Theta}$

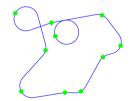
$$\sum_{i=1}^{n} \mathcal{L}(\boldsymbol{q}_{\sigma_i}, \boldsymbol{q}_{\sigma_{i+1}}) + \mathcal{L}(\boldsymbol{q}_{\sigma_n}, \boldsymbol{q}_{\sigma_1}) \qquad \text{ where }$$

subject to

$$\boldsymbol{q}_i = (\boldsymbol{p}_i, \theta_i) \ i = 1, \dots, n,$$

$$\mathcal{L}(\boldsymbol{q}_{\sigma_i}, \boldsymbol{q}_{\sigma_j})$$
 is the length of Dubins path between $\boldsymbol{q}_{\sigma_i}$ and $\boldsymbol{q}_{\sigma_i}$.

The continuous domain of the heading angles is simular to the regions in the TSPN-like problem formulations.



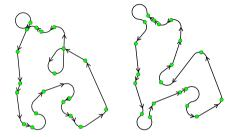


Challenges of the Dubins Traveling Salesman Problem

- The key difficulty of the DTSP is that the path length mutually depends on
 - Order of the visits to the locations:
 - Headings at the target locations.

We need the sequence to determine headings, but headings may influence the sequence.

- The Dubins TSP is sequence dependent problem.
- Two fundamental approaches can be found in literature.



- 1. Decoupled approach based on a given sequence of the locations, e.g., found by a solution of the Euclidean TSP.
- 2. Sampling-based approach with sampling of the headings at the locations into discrete sets of values and considering the problem as the variant of the Generalized TSP.

Besides, further approaches are

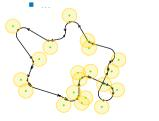
- Genetic and memetic techniques (evolutionary algorithms);
- Unsupervised learning based approaches.

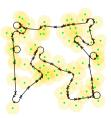
Jan Faigl, 2020



Existing Approaches to the DTSP(N)

- Heuristic (decoupled & evolutionary) approaches
 - Savla et al., 2005
 - Ma and Castanon, 2006
 - Macharet et al., 2011
 - Macharet et al., 2012
 - Ny et al., 2012
 - Yu and Hang, 2012
 - Macharet et al., 2013
 - Zhant et al., 2014
 - Macharet and Campost, 2014
 - Váňa and Faigl, 2015
 - Isaiah and Shima, 2015





- Sampling-based approaches
 - Obermeyer, 2009
 - Oberlin et al., 2010
 - Macharet et al., 2016
- Convex optimization
 - (Only if the locations are far enough)
 - Goac et al., 2013
- Lower bound for the DTSP
 - Dubins Interval Problem (DIP)
 - Manyam et al., 2016
 - DIP-based inform sampling
 - Váňa and Faigl, 2017
- Lower bound for the DTSPN
 - Using Generalized DIP (GDIP)
 - Váňa and Faigl, 2018, 2020



Jan Faigl, 2020

Planning with Dubins Vehicle – Summary

• The optimal path connecting two configurations can be found analytically.

E.g., for UAVs that usually operates in environment without obstacles.

- The Dubins maneuvers can also be used in randomized-sampling based motion planners, such as RRT, in the control based sampling.
- Dubins vehicle model can be considered in the multi-goal path planning such as surveillance, inspection or monitoring missions to periodically visits given target locations (areas).
- Dubins Touring Problem (DTP)

Given a sequence of locations, what is the shortest path visting the locations, i.e., what are the headings of the vehicle at the locations.

Dubins Traveling Salesman Problem (DTSP)

Given a set of locations, what is the shortest Dubins path that visits each location exactly once and returns to the origin location.

Dubins Orienteering Problem (DOP)

Given a set of locations, each with associated reward, what is the Dubins path visiting the most rewarding locations and not exceeding the given travel budget.



Outline

- Dubins Vehicle and Dubins Planning
- Dubins Touring Problem (DTP)
- Dubins Traveling Salesman Problem
- Dubins Traveling Salesman Problem with Neighborhoods
- Dubins Orienteering Problem
- Dubins Orienteering Problem with Neighborhoods
- Planning in 3D Examples and Motivations



Dubins Touring Problem – DTP

For a sequence of the *n* waypoint locations $P = (p_1, ..., p_n)$, $p_i \in \mathbb{R}^2$, the **Dubins Touring Problem (DTP)** stands to determine the **optimal headings** $T = \{\theta_1, ..., \theta_n\}$ at the waypoints q_i such that

$$\begin{array}{ll} \text{minimize }_{\mathcal{T}} & \mathcal{L}(\mathcal{T}, \mathcal{P}) = \sum_{i=1}^{n-1} \mathcal{L}(q_i, q_{i+1}) + \mathcal{L}(q_n, q_1) \\ \text{subject to} & q_i = (p_i, \theta_i), \ \theta_i \in [0, 2\pi), \ p_i \in \mathcal{P}, \end{array}$$

where $\mathcal{L}(q_i, q_j)$ is the length of the Dubins maneuver connecting q_i with q_j .

- The DTP is a continuous optimization problem.
- The term $\mathcal{L}(q_n, q_1)$ is for possibly closed tour that can be for example requested in the TSP with Dubins vehicle, a.k.a. DTSP.

On the other, the DTP can also be utilized for open paths such as solutions of the OP with Dubins vehicle.

In some cases, it may be suitable to relax the heading at the first/last locations in finding closed tours (i.e., solving DTSP).

AAY

Jan Faigl, 2020

DT

DTSPN

DC

DOPN

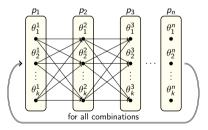
Planning in 3D

Sampling-based Solution of the DTP

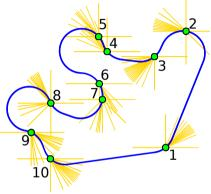
For a closed sequence of the waypoint locations

 $P=(p_1,\ldots,p_n).$

We can sample possible heading values at each location *i* into a discrete set of *k* headings, i.e., Θⁱ = {θⁱ₁,...,θⁱ_k} and create a graph of all possible Dubins maneuvers.



• For a set of heading samples, the optimal solution can be found by a forward search of the graph in $O(nk^3)$.

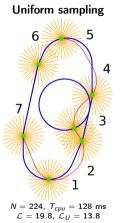


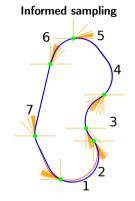
For open sequence we do not need to evalute all possible initial headings, and the complexity is $O(nk^2)$.

The problem is to determine the most suitable heading samples.



Example of Heading Sampling - Uniform vs. Informed





 $N = 128, \ T_{cpu} = 76 \ {
m ms}$ ${\cal L} = 14.4, \ {\cal L}_U = 14.2.$

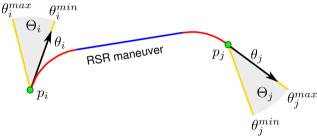
- N is the total number of samples, i.e., 32 samples per waypoint for uniform sampling.
- *L* is the length of the tour (blue) and *L*_U is the lower bound (red) determined as a solution of the Dubins Interval Problem (DIP).

Jan Faigl, 2020

Dubins Interval Problem (DIP)

- Dubins Interval Problem (DIP) is a generalization of Dubins maneuvers to the shortest path connecting two points p_i and p_j.
- In the DIP, the leaving interval Θ_i at p_i and the arrival interval Θ_j at p_j are consider (not a single heading value).
- The optimal solution can be found analytically.

Manyam et al. (2015)



- Solution of the DIP is a tight lower bound for the DTP.
- Solution of the DIP is not a feasible solution of the DTP.

Notice, for $\Theta_i = \Theta_j = \langle 0, 2\pi \rangle$ the optimal maneuver for DIP is a straight line segment.

Jan Faigl, 2020

B4M36UIR - Lecture 07: Data Collection with Dubins Vehicles

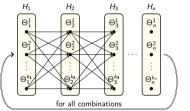


19 / 69

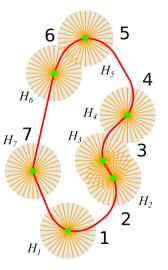
D

Lower Bound of the DTP

■ For a discrete set of heading intervals *H* = {*H*₁,...,*H_n*}, where *H_i* = {*Θ_i¹*, *Θ_i²*,...,*Θ_i^{k_i*}, a similar graph as for the DTP can be constructed with the edge cost determined by the solution of the associated DIP.}



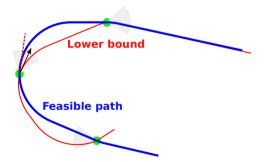
 The forward search of the graph with dense samples provides a tight lower bound of the DTP. Manyam and Rathinam, 2015



Lower Bound and Feasible Solution of the DTP

• The arrival and departure angles may not be the same.

The lower bound solution is not a feasible solution of the DTP.

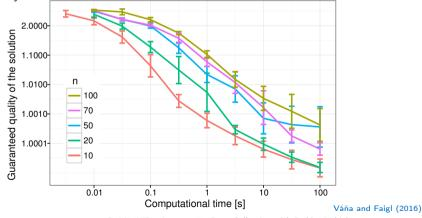


• DTP solution – use any particular heading of each interval in the lower bound solution.



The DIP-based Sampling of Headings in the DTP

- Using heading intervals for a sequence of waypoints and a solution of the DIP, we can determine lower bound of the DTP using the forward search graph as for the DTP.
- The ratio between the lower bound and feasible solution of the DTP provides an estimation of the solution quality.





DTSPN

Iteratively-Refined Informed Sampling (IRIS) of Headings in the Solution of the DTP

- Iterative refinement of the heading intervals \mathcal{H} up to the angular resolution ϵ_{req} .
- The angular resolution is gradually decreased for the most promising intervals.
- refineDTP divide the intervals of the lower bound solution.
- solveDTP solve DTP using the heading from the refined intervals.
- It simultaneously provides feasible and lower bound solutions of the DTP.

The lower bound provides a tight estimation of the solution quality.

$$\begin{array}{l} \hline \textbf{Algorithm 1: Iterative Informed Sampling-based DTP Algorithm} \\ \hline \textbf{Input: \mathcal{P} - Target locations to be visited} \\ \hline \textbf{Input: ϵ_{req} - Requested angular resolution} \\ \hline \textbf{Input: α_{req} - Requested quality of the solution} \\ \hline \textbf{Output: T - A tour visiting the targets} \\ \hline \epsilon \leftarrow 2\pi & // \text{ initial angular resolution;} \\ \hline \mathcal{H} \leftarrow \text{createIntervals}(\mathcal{P}, \epsilon) & // \text{ initial intervals;} \\ \hline \mathcal{L}_L \leftarrow 0 & // \text{ init lower bound;} \\ \hline \mathcal{L}_U \leftarrow \infty & // \text{ init upper bound;} \\ \hline \textbf{while $\epsilon > \epsilon_{req}$ and $\mathcal{L}_U/\mathcal{L}_L > \alpha_{req}$ do} \\ \hline e \leftarrow \epsilon/2; \\ (\mathcal{H}, \mathcal{L}_L) \leftarrow \texttt{refineDTP}(\mathcal{P}, \epsilon, \mathcal{H}); \\ (T, \mathcal{L}_U) \leftarrow \texttt{solveDTP}(\mathcal{P}, \mathcal{H}); \\ \hline \textbf{end} \end{array}$$

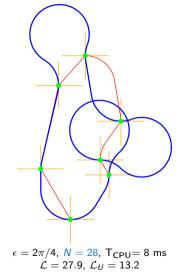
return T;

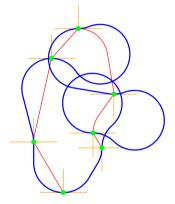
Faigl, J., Váňa, P., Saska, M., Báča, T., and Spurný, V.: *On solution of the Dubins touring problem*, ECMR, 2017.

The first solution is provided very quickly – any-time algorithm.



Uniform vs Informed Sampling

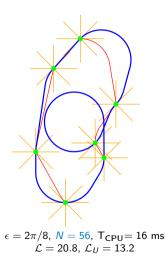


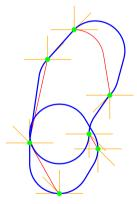


 $\epsilon = 2\pi/4, \ N = 21, \ T_{CPU} = 8 \ ms$ $\mathcal{L} = 29.9, \ \mathcal{L}_U = 13.2$



Uniform vs Informed Sampling



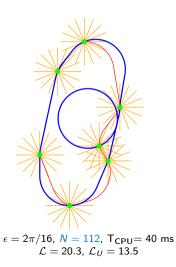


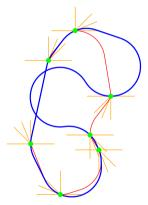
$$\epsilon = 2\pi/8, \ N = 28, \ \mathsf{T}_{\mathsf{CPU}} = 20 \ \mathrm{ms}$$

 $\mathcal{L} = 21.0, \ \mathcal{L}_U = 13.2$



Uniform vs Informed Sampling





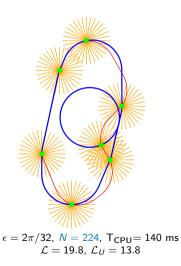
$$\epsilon = 2\pi/16, \ N = 35, \ T_{CPU} = 24 \ ms$$

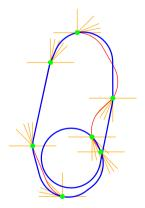
 $\mathcal{L} = 20.1, \ \mathcal{L}_U = 13.5$



DTS

Uniform vs Informed Sampling





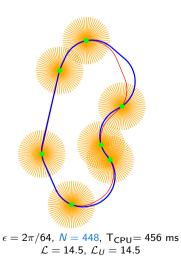
$$\epsilon = 2\pi/32, N = 44, T_{CPU} = 32 \text{ ms}$$

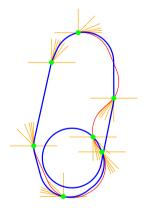
 $\mathcal{L} = 19.9, \mathcal{L}_U = 13.8$



DTS

Uniform vs Informed Sampling

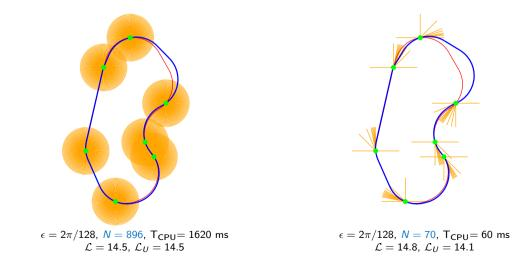




 $\epsilon = 2\pi/64, \ N = 51, \ T_{CPU} = 48 \ ms$ $\mathcal{L} = 19.9, \ \mathcal{L}_U = 13.9$

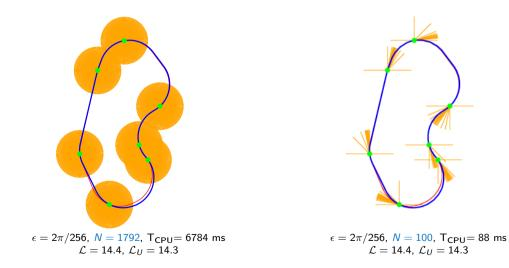


Uniform vs Informed Sampling





Uniform vs Informed Sampling



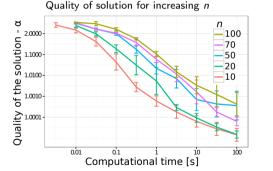


DTSP

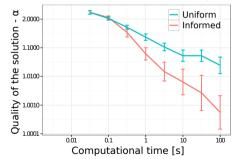
FSPN

Results and Comparison with Uniform Sampling

- Random instances of the DTSP with a sequence of visits to the targets determined as a solution of the Euclidean TSP.
- The waypoints placed in a squared bounding box with the side $s = (\rho \sqrt{n})/d$ for the $\rho = 1$ and density d = 0.5.



Comparision with the uniform sampling



- The informed sampling-based approach provides solutions up to 0.01% from the optima.
- A solution of the DTP is a fundamental bulding block for routing problems with Dubins vehicle.



Outline

DTSP

- Dubins Vehicle and Dubins Planning
- Dubins Touring Problem (DTP)
- Dubins Traveling Salesman Problem
- Dubins Traveling Salesman Problem with Neighborhoods
- Dubins Orienteering Problem
- Dubins Orienteering Problem with Neighborhoods
- Planning in 3D Examples and Motivations



Dubins Traveling Salesman Problem (DTSP)

- 1. Determine a closed shortest Dubins path visiting each location $p_i \in P$ of the given set of *n* locations $P = \{p_1, \ldots, p_n\}, p_i \in \mathbb{R}^2$.
- 2. Permutation $\Sigma = (\sigma_1, \ldots, \sigma_n)$ of visits.

Sequencing part of the problem

3. Headings $\Theta = \{\theta_{\sigma_1}, \theta_{\sigma_2}, \dots, \theta_{\sigma_n}\}$ for $p_{\sigma_i} \in P$.



DTSP is an optimization problem over all possible permutations Σ and headings Θ in the states (q_{σ1}, q_{σ2},..., q_{σn}) such that q_{σi} = (p_{σi}, θ_{σi})

$$\begin{array}{ll} \text{minimize}_{\Sigma,\Theta} & \sum_{i=1}^{n-1} \mathcal{L}(q_{\sigma_i},q_{\sigma_{i+1}}) + \mathcal{L}(q_{\sigma_n},q_{\sigma_1}) \\ \text{subject to} & q_i = (p_i,\theta_i) \ i = 1,\ldots,n, \end{array}$$

where $\mathcal{L}(q_{\sigma_i}, q_{\sigma_i})$ is the length of Dubins path between q_{σ_i} and q_{σ_i} .



27 / 69

Jan Faigl, 2020

Decoupled Solution of the DTSP – Alternating Algorithm

Alternating Algorithm (AA) provides a solution of the DTSP for an even number of

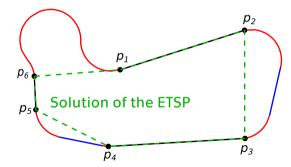
DTSP

targets n.

Savla, K., Frazzoli, E., Bullo, F.: On the point-to-point and traveling salesperson problems for Dubins'vehicle, IEE American Control Conference, 2005.

- 1. Solve the related Euclidean TSP. Relaxed motion constraints
- 2. Establish headings for even edges using straight line segments.
- 3. Determine optimal maneuvers for odd edges using the analytical form for Dubins maneuvers.

Headings are known.



Courtesv of P. Váňa



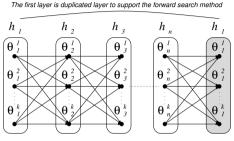
DTSP with the Given Sequence of the Visits to the Targets

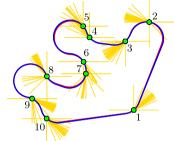
- If the sequence of the visits Σ to the target locations is given.
- the problem is to determine the optimal heading at each location.
- and the problem becomes the Dubins Touring Problem (DTP).
- Let for each location g_i ∈ G sample possible heading to k values, i.e., for each g_i the set of headings be h_i = {θ₁¹,...,θ₁^k}.
- Since Σ is given, we can construct a graph connecting two consecutive locations in the sequence by all possible headings.
- For such a graph and particular headings {h₁,..., h_n}, we can find an optimal headings and thus, the optimal solution of the DTP.

Planning in 3D

DTSP as a Solution of the DTP

DTSP





- The edge cost corresponds to the length of Dubins maneuver.
- Better solution of the DTP can be found for more samples, which will also improve the DTSP but only for the given sequence.

Two questions arise for a practical solution of the DTP.

• How to sample the headings? More samples makes finding solution more demanding.

We need to sample the headings in a "smart" way, i.e., guided sampling using lower bound of the DTP?

• What is the solution quality? Is there a tight lower bound?

Yes, the lower bound can be computed as a solution of the Dubins Interval Problem (DIP). $^{
m J}$

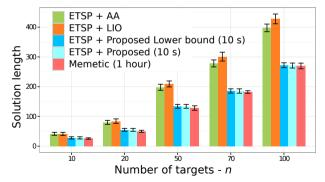
DTP Solver in Solution of the DTSP

• The solution of the DTP can be used to solve DTSP for the given sequence of the waypoints.

DTSP

E.g., determined as a solution of the Euclidean TSP as in the Alternating Algorithm.

 Comparision with the Alternating Algorithm (AA), Local Iterative Optimization (LIO), and Memetic algorithm.



AA – Savla et al., 2005, LIO – Váňa & Faigl, 2015, Memetic – Zhang et al. 2014



B4M36UIR - Lecture 07: Data Collection with Dubins Vehicles

31 / 69

DTSP – Sampling-based Approach

 Sampled heading values can be directly utilized to find the sequence as a solution of the Generalized Traveling Salesman Problem (GTSP).

Notice For Dubins vehicle, it is the Generalized Asymmetric TSP (GATSP).

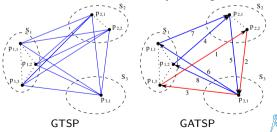
The problem is to determine a shortest tour in a graph that visits all specified subsets of the graph's vertices.

The TSP is a special case of the GTSP when each subset to be visited consists just a single vertex.

• GATSP \rightarrow ATSP;

Noon and Bean (1991)

- ATSP can be solved by LKH;
- ATSP → TSP, which can be solved optimally, e.g., by Concorde.



Outline

- Dubins Vehicle and Dubins Planning
- Dubins Touring Problem (DTP)
- Dubins Traveling Salesman Problem
- Dubins Traveling Salesman Problem with Neighborhoods
- Dubins Orienteering Problem
- Dubins Orienteering Problem with Neighborhoods
- Planning in 3D Examples and Motivations



Jan Faigl, 2020

Dubins Traveling Salesman Problem with Neighborhoods

- In surveillance planning, it may be required to visit a set of target regions $G = \{R_1, \ldots, R_n\}$ by the Dubins vehicle.
- Then, for each target region R_i, we have to determine a particular point of the visit p_i ∈ R_i and DTSP becomes the Dubins Traveling Salesman Problem with Neighborhoods (DTSPN). In addition to Σ and headings Θ, waypoint locations P have to be determined.
- DTSPN is an optimization problem over all permutations Σ , headings $\Theta = \{\theta_{\sigma_1}, \ldots, \theta_{\sigma_n}\}$ and points $P = (p_{\sigma_1}, \ldots, p_{\sigma_n})$ for the states $(q_{\sigma_1}, \ldots, q_{\sigma_n})$ such that $q_{\sigma_i} = (p_{\sigma_i}, \theta_{\sigma_i})$ and $p_{\sigma_i} \in R_{\sigma_i}$:

$$\begin{array}{ll} \text{minimize}_{\Sigma,\Theta,P} & \sum_{i=1}^{n-1} \mathcal{L}(q_{\sigma_i},q_{\sigma_{i+1}}) + \mathcal{L}(q_{\sigma_n},q_{\sigma_1}) \\ \text{subject to} & q_i = (p_i,\theta_i), p_i \in R_i \ i = 1,\ldots,n. \end{array}$$

• $\mathcal{L}(q_{\sigma_i}, q_{\sigma_j})$ is the length of the shortest possible Dubins maneuver connecting the states q_{σ_i} and q_{σ_j} .



Jan Faigl, 2020

B4M36UIR - Lecture 07: Data Collection with Dubins Vehicles

34 / 69

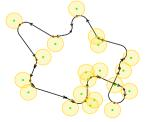
DTSPN – Approches and Examples of Solution

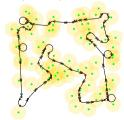
- Similarly to the DTSP, also the DTSPN can be addressed by
 - Decoupled approaches for which a sequence of visits to the regions can be found as a solution of the ETSP(N);
 - **Sampling-based approaches** and formulation as the GATSP.
 - Clusters of sampled waypoint locations each with sampled possible heading values.
 - Soft-computing techniques such as memetic algorithms.
 - Unsupervised learning techniques.

Váňa and Faigl (IROS 2015), Faigl and Váňa (ICANN 2016, IJCNN 2017)

Similarly to the lower bound of the DTSP based on the Dubins Interval Problem (DIP) a lower bound for the DTSPN can be computed using the Generalized DIP (GDIP).



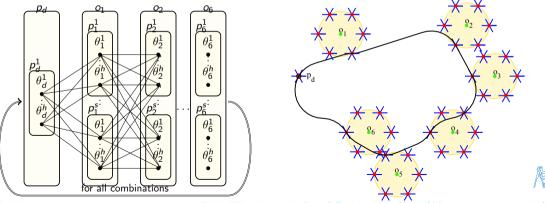




Jan Faigl, 2020

DTSPN – Decoupled Approach

- 1. Determine a sequence of visits to the n target regions as the solution of the ETSP.
- 2. Sample possible waypoint locations and for each such a location sample possible heading values, e.g., *s* locations per each region and *h* heading per each location.
- 3. Construct a search graph and determine a solution in $O(n(sh)^3)$.
- 4. An example of the search graph for n = 6, s = 6, and h = 6.



DTSPN – Local Iterative Optimization (LIO)

- Instead of sampling into a discrete set of waypoint locations each with sampled possible headings, we can perform local optimization, e.g., hill-climbing technique.
- At each waypoint location p_i , the heading can be $\theta_i \in [0, 2\pi)$.
- A waypoint location p_i can be parametrized as a point on the bounday of the respective region R_i , i.e., as a parameter $\alpha \in [0, 1)$ measuring a normalized distance on the boundary of R_i .
- The multi-variable optimization is treated independenly for each particular variable θ_i and α_i iteratively.

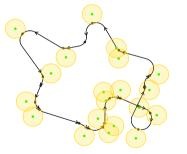
Algorithm 2: Local Iterative Optimization (LIO) for the DTSPN

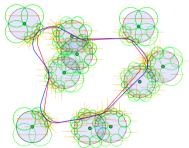
Váňa, P. and Faigl, J.: On the Dubins Traveling Salesman Problem with Neighborhoods, IROS, 2015, pp. 4029–4034.



Lower Bound for the DTSP with Neighborhoods Generalized Dubins Interval Problem

- In the DTSPN, we need to determine the headings and also the waypoint locations.
- The Dubins Interval Problem (DIP) is not sufficient to provide tight lower-bound.





Generalized Dubins Interval Problem (GDIP) can be utilized for the DTSPN similarly as the DIP for the DTSP.




Váňa and Faigl: Optimal Solution of the Generalized Dubins Interval Problem, RSS 2018, best student paper finalist.

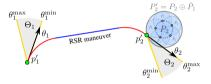
Generalized Dubins Interval Problem (GDIP)

Determine the shortest Dubins maneuver connecting P_i and P_j given the angle intervals $\theta_i \in [\theta_i^{\min}, \theta_i^{\max}]$ and $\theta_j \in [\theta_j^{\min}, \theta_j^{\max}]$.

Full problem (GDIP)





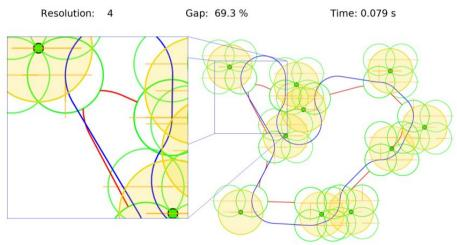


• **Optimal solution** – Closed-form expressions for (1–6) and convex optimization (7).

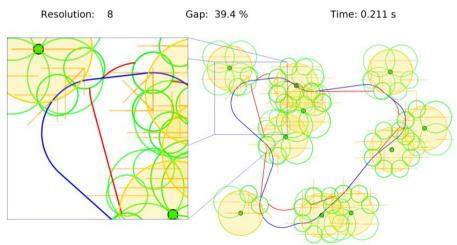
1) S type	2) CS type	3) C $_{\psi}$ type	Average computational time				
01 01 ×12	UC	A Cara		Problem	Time [μ s]	Ratio	
		×	7) C $\overline{C}_{oldsymbol{\psi}}$ type	Dubins maneuver	0.4	1.0	
4) CSC type	5) CSC type	6) CC _⊕ C type	\bigcap	DIP	1.1	3.0	
4) COC type	s) ese type	$o) CC_{\psi} C type$, Aug	GDIP	5.4	14.5	
A Contraction of the contraction	K Core		At 1	https://github.com	1b.com/comrob/gdip		



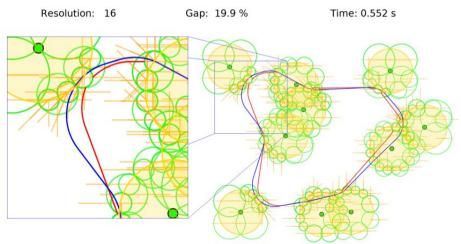
Váňa, P. and Faigl, J.: Optimal Solution of the Generalized Dubins Interval Problem Finding the Shortest Curvature-constrained Path Through a Set of Regions, Autonomous Robots, 44(7):1359-1376, 2020.



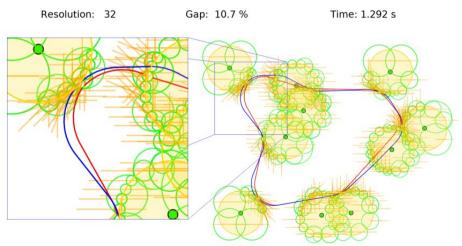






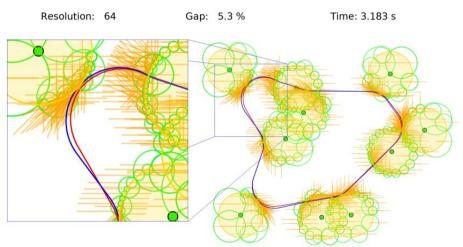




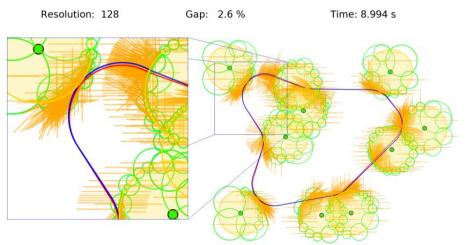




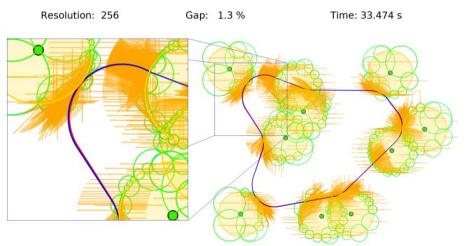
DTSP







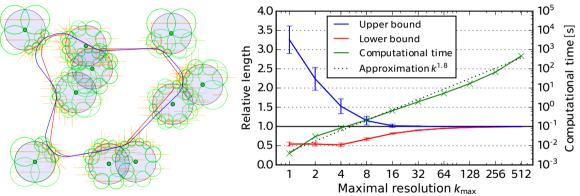






DTSPN – Convergence to the Optimal Solution

• For a given sequence of visits to the target regions (locations).



- The algorithm scales linearly with the number of locations.
- Complexity of the algorithm is approximately $\mathcal{O}(nk^{1.8})$.

https://github.com/comrob/gdip



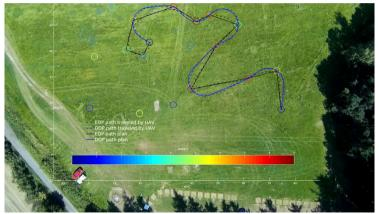
Outline

- Dubins Vehicle and Dubins Planning
- Dubins Touring Problem (DTP)
- Dubins Traveling Salesman Problem
- Dubins Traveling Salesman Problem with Neighborhoods
- Dubins Orienteering Problem
- Dubins Orienteering Problem with Neighborhoods
- Planning in 3D Examples and Motivations



Data Collection / Surveillance Planning with Travel Budget

- Visit the most important targets because of limited travel budget.
- The problem can be formulated as the Orienteering Problem with Dubins vehicle, a.k.a. Dubins Orienteering Problem (DOP). Robert Pěnička, Jan Faigl, Petr Váňa and Martin Saska, RA-L 2017



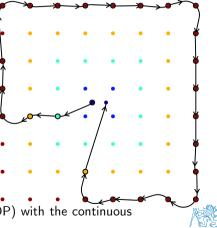


http://mrs.felk.cvut.cz/icra17dop

Dubins Orienteering Problem

- Curvature-constrained data collection path respecting Dubins vehicle model with the minimal turning radius ρ and constant forward velocity v.
- The path is a sequence of waypoints $q_i \in SE(2)$, $q = (s, \theta)$
- In addition to S_k, k, Σ (OP) determine headings $\Theta = (\theta_{\sigma_1}, \dots, \theta_{\sigma_k})$ such that

$$\begin{array}{ll} \text{maximize}_{k,S_k,\Sigma} & R = \sum_{i=1}^k r_{\sigma_i} \\ \text{subject to} & \sum_{i=2}^k \mathcal{L}(q_{\sigma_{i-1}},q_{\sigma_i}) \leq \mathsf{T}_{\max}, \\ q_{\sigma_i} = (s_{\sigma_i},\theta_{\sigma_i}), s_{\sigma_i} \in S, \theta_{\sigma_i} \in \mathbb{S}^1 \\ s_{\sigma_1} = s_1, s_{\sigma_k} = s_n \end{array}$$



The problem combines discrete combinatorial optimization (OP) with the continuous optimization for determining the vehicle headings.

Jan Faigl, 2020

Variable Neighborhood Search (VNS)

Variable Neighborhood Search (VNS) is a general metaheuristic for combinatorial optimization (routing problems).

Hansen, P. and Mladenović, N. (2001): Variable neighborhood search: Principles and applications. European Journal of Operational Research.

- The VNS is based on shake and local search procedures.
 - Shake procedure aims to escape from local optima by changing the solution within the neighborhoods N<sub>1,...,k_{max}.
 The neighborhoods are particular operators.
 </sub>
 - Local search procedure searches fully specific neighborhoods of the solution using *I_{max}* predefined operators.



Variable Neighborhood Search (VNS) for the DOP

• The solution is the first k locations of the sequence of all target locations satisfying T_{max} .

Sevkli Z., Sevilgen F.E.: Variable Neighborhood Search for the Orienteering Problem, SCIS, 2006.

- It is an improving heuristics, i.e., an initial solution has to be provided.
- A set of predefined neighborhoods are explored to find a better solution.
- Shake explores the configuration space and escape from a local minima using
 - Insert moves one random element;
 - Exchange exchanges two random elements.
- Local Search optimizes the solution using
 - Path insert moves a random sub-sequence;
 - Path exchange exchanges two random sub-sequences.
- Randomized VNS examines only n² changes in the Local Search procedure in each iteration.

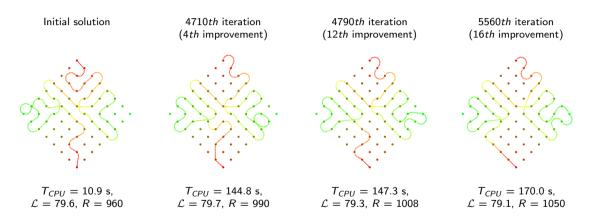








Evolution of the VNS Solution to the DOP





Possible Solutions of the Dubins Orienteering Problem

1. Solve the Euclidean OP (EOP) and then determine Dubins path.

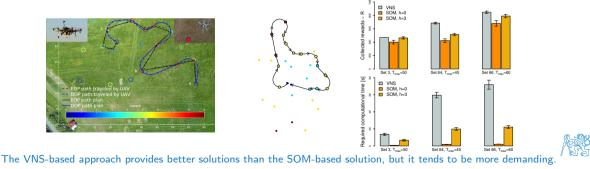
The final path may exceed the budget and the vehicle can miss the locations because of motion control.

- 2. Directly solve the Dubins Orienteering Problem (DOP) such as
 - Sample possible heading values and use Variable Neighborhood Search (VNS);

Pěnička, R., Faigl, J., Váňa, P., and Saska, M.: *Dubins Orienteering Problem*, IEEE Robotics and Automation Letters, 2(2):1210–1217, 2017.

Unsupervised learning based on Self-Organizing Maps (SOM);

Faigl, J.: Self-organizing map for orienteering problem with dubins vehicle, Advances in Self-Organizing Maps, Learning Vector Quantization, Clustering and Data Visualization, 2017, pp. 125–132.



Jan Faigl, 2020

B4M36UIR - Lecture 07: Data Collection with Dubins Vehicles

54 / 69

DOPN

Outline

- Dubins Vehicle and Dubins Planning
- Dubins Touring Problem (DTP)
- Dubins Traveling Salesman Problem
- Dubins Traveling Salesman Problem with Neighborhoods
- Dubins Orienteering Problem
- Dubins Orienteering Problem with Neighborhoods
- Planning in 3D Examples and Motivations



Dubins Orienteering Problem with Neighborhoods

- Curvature-constrained path respecting Dubins vehicle model.
- Each waypoint consists of location $p \in \mathbb{R}^2$ and the heading $\theta \in \mathbb{S}^1$.
- In addition to S_k, k, Σ determine locations $P_k = (p_{\sigma_1}, \dots, p_{\sigma_k})$ and headings $\Theta = (\theta_{\sigma_1}, \dots, \theta_{\sigma_k})$ such that

$$\begin{array}{ll} \text{maximize}_{k,S_k,\Sigma} & R = \sum_{i=1}^k r_{\sigma_i} \\ \text{subject to} & \sum_{i=2}^k \mathcal{L}(q_{\sigma_{i-1}},q_{\sigma_i}) \leq \mathsf{T}_{\max}, \\ q_{\sigma_i} = (p_{\sigma_i},\theta_{\sigma_i}), p_{\sigma_i} \in \mathbb{R}^2, \theta_{\sigma_i} \in \mathcal{S}^1 \\ ||p_{\sigma_i},s_{\sigma_i}|| \leq \delta, s_{\sigma_i} \in \mathcal{S}_k \\ p_{\sigma_1} = s_1, p_{\sigma_k} = s_n \end{array}$$

DOPN

We need to solve the continuous optimization for determining the vehicle heading at each waypoint and the waypoint locations $P_k = \{p_{\sigma_1}, \dots, p_{\sigma_k}\}, p_{\sigma_i} \in \mathbb{R}^2$. Jan Faigl. 2020 B4M36UIR - Lecture 07: Data Collection with Dubins Vehicles

OTSPN

Variable Neighborhoods Search (VNS) for the DOPN

Algorithm 3: VNS based method for the DOPN **Input** : S – Set of the target locations Input : T_{max} – Maximal allowed budget **Input** : o – Initial number of position waypoints for each target **Input** : m – Initial number of heading values for each waypoints **Input** : r_i – Local wavpoint improvement ratio Input : Imax - Maximal neighborhood number **Output**: *P* – Found data collecting path $S_r \leftarrow \text{getReachableLocations}(S, \mathsf{T}_{\max})$ $P \leftarrow \text{createInitialPath}(S_r, \mathsf{T}_{\max})$ // greedy while Stopping condition is not met do $l \leftarrow 1$ while $l \leq l_{max}$ do $P' \leftarrow \text{shake}(P, I)$ $P'' \leftarrow \text{localSearch}(P', I, r_i)$ if $\mathcal{L}_d(P'') \leq Tmax$ and [[R(P'') > R(P)] or [R(P'') == (P) and $\mathcal{L}_d(P'') < \mathcal{L}_d(P)\mathcal{L}_d(P'')]]$ then $P \leftarrow P''$ $l \leftarrow 1$ else $| / \leftarrow / + 1$ end end end

The particular *I* for the individual operators of the **shake** procedure are:

DOPN

- Waypoint Shake (l = 1);
- Path Move (*l* = 2);
- Path Exchange (l = 3).

The **local search** procedure consists of three operators and the particular *I* for the individual operators of the **local search** procedure are:

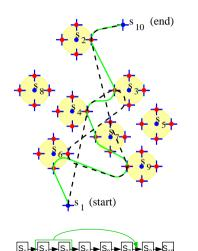
- Waypoint Improvement (*l* = 1);
- One Point Move (l = 2);
- One Point Exchange (l = 3).

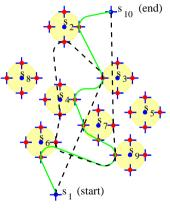
Pēnička, R., Faigl, J., Saska, M., and Váňa, P.: Data collection planning with non-zero sensing distance for a budget and curvature constrained unmanned aerial vehicle, Autonomous Robots, 43(8):1937–1956, 2019.

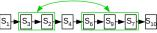
Pěnička, R., Faigl, J., Váňa, P., and Saska, M.: Dubins Orienteering Problem with Neighborhoods, No. International Conference on Unmanned Aircraft Systems (ICUAS), 2017, pp. 1555–1562.

VNS for DOPN – Example of the Shake Operators Path Move

Path Exchange









Jan Faigl, 2020

B4M36UIR - Lecture 07: Data Collection with Dubins Vehicles

58 / 69

Comparision of the DOPN Solvers

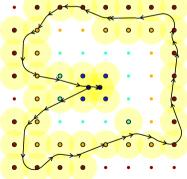
- VNS-based DOPN solver with s = 16 sampled waypoint locations per sensor and h = 16 heading samples per waypoint location. Pēnička, Faigl, et al. (ICUAS 2017)
- SOM-based DOPN solver with h = 3.

Faigl, Pěnička (IROS 2017)

DOPN

 Aggregate results using average relative percentage error (ARPE) and relative percentage error (RPE) to the reference (best found) solution.

Problem set	VNS-based		SOM-based $(h = 3)$			
Froblem set	ARPE	T _{cpu} * [s]	RPE	ARPE	T _{cpu} [s]	
Set 3, $\delta=0.0$	1.0	1,178.9	3.6	7.4	7.0	
Set 3, $\delta=$ 0.5	0.9	13,273.3	6.6	10.6	7.9	
Set 3, $\delta=1.0$	0.5	13,304.4	5.5	9.2	8.3	
Set 64, $\delta=0.0$	1.9	5,272.2	17.4	23.8	17.9	
Set 64, $\delta=0.5$	2.8	13,595.6	18.7	24.2	20.2	
Set 64, $\delta=1.0$	1.3	13,792.3	9.9	15.2	22.2	
Set 66, $\delta=0.0$	1.5	6,546.6	3.6	9.1	22.9	
Set 66, $\delta=0.5$	1.4	13,650.1	6.7	11.8	25.5	
Set 66, $\delta=1.0$	3.2	13,824.5	16.1	21.3	26.7	



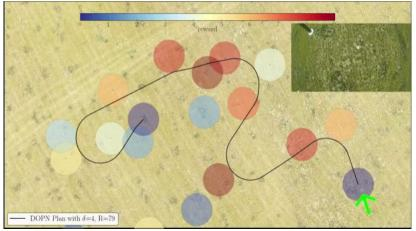
 $ho = {f 1.0}, \; \delta = {f 1.25}, \; R = {f 1185}$

*The results have been obtained with a grid Xeon CPUs running at 2.2 GHz to 3.4 GHz due to computational requirements.

DOPN – Example of Solution and Practical Deployment

• VNS-based solution of the DOPN.

Pěnička, R., Faigl, J., Váňa, P., and Saska, M.: *Dubins Orienteering Problem with Neighborhoods*, International Conference on Unmanned Aircraft Systems (ICUAS), 2017, pp. 1555–1562.





Outline

- Dubins Vehicle and Dubins Planning
- Dubins Touring Problem (DTP)
- Dubins Traveling Salesman Problem
- Dubins Traveling Salesman Problem with Neighborhoods
- Dubins Orienteering Problem
- Dubins Orienteering Problem with Neighborhoods
- Planning in 3D Examples and Motivations

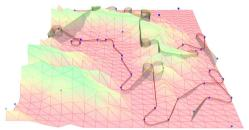


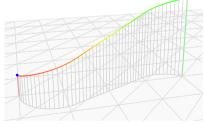
3D Data Collection Planning with Dubins Airplane Model

Dubins Airplane model describes the vehicle state $q = (p, \theta, \psi), \ p \in \mathbb{R}^3$ and $\theta, \psi \in \mathbb{S}^1$ as $\begin{bmatrix} \dot{x} \\ \dot{y} \\ \dot{z} \\ \dot{\theta} \end{bmatrix} = v \begin{bmatrix} \cos \theta \cdot \cos \psi \\ \sin \theta \cdot \cos \psi \\ \sin \psi \\ u_{\theta} \cdot \rho^{-1} \end{bmatrix}.$

H. Chitsaz and S. M. LaValle: *Time-optimal paths for a Dubins airplane*. IEEE Conference on Decision and Control. 2007. pp. 2379–2384.

- Constant forward velocity v, the minimal turning radius ρ , and limited pitch angle, i.e., $\psi \in$ $[\psi_{\min}, \psi_{\max}].$
- u_{θ} controls the vehicle heading, $|u_{\theta}| < 1$, and v is the forward velocity.
- Generation of the 3D trajectory is based on the 2D Dubins maneuver.
- If altitude changes are too high, additional helix segments are inserted. Jan Faigl, 2020







D

TSPN

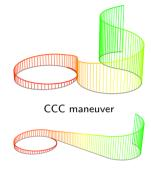
DOP

DOPN

Planning in 3D

The DTSPN in 3D

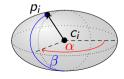
- Using the same principles as for the DTSPN in 2D, we can generalize the approaches for 3D planning using the Dubins Airplane model instead of simple Dubins vehicle.
- The regions can be generalized to 3D and the problem can be addressed by decoupled or sampling-based approaches, i.e., using GATSP formulation.
- In the case of LIO, we need a parametrization of the possible waypoint location, such as point on the object boundary.







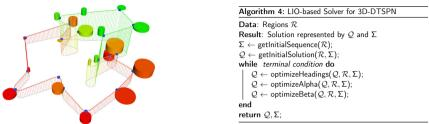







63 / 69

Solutions of the 3D-DTSPN



 Solutions based on LIO (ETSP+LIO), TSP with the travel cost according to Dubins Airplane Model (DAM-TSP+LIO), and sampling-based approach with transformation of the GTSP to the ATSP solved by LKH.

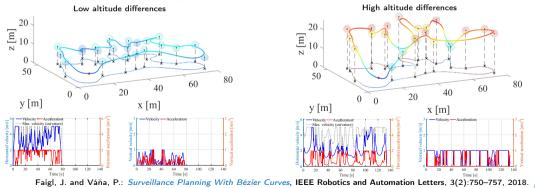




Váňa, P., Faigl, J., Sláma, J., and Pěnička, R.: Data collection planning with Dubins airplane model and limited travel budget European Conference on Mobile Robots (ECMR), 2017.

3D Surveillance Planning

- Parametrization of smooth 3D multi-goal trajectory as a sequence of Bézier curves.
- Unsupervised learning for the TSPN can be generalized for such trajectories.
- During the solution of the sequencing part of the problem, we can determine a velocity profile along the curve and compute the so-called *Travel Time Estimation* (TTE).
- Bézier curves better fit the limits of the multi-rotor UAVs that are limited by the maximal accelerations and velocities rather than minimal turning radius as for Dubins vehicle.



Low altitude differences saturate horizontal velocity while high altitudes changes saturate vertical velocity.

Jan Faigl, 2020

B4M36UIR – Lecture 07: Data Collection with Dubins Vehicles


65 / 69


DTS

Multi-Vehicle Multi-Goal Planning with Limited Travel Budget -

Curvature-Constrained Team Orienteering Problem (with Neighborhoods)


- Operational time of multi-rotor aerial vehicles is limited and only a subset of locations can be visited.
- Planning multi-goal trajectories as a sequence of Bézier curves.





Orienteering Problem with Bézier curves: Non-crossing field experiment with 3 multi-rotor drones

- Targets are mised in a case of colliding trajectories, because of local collision avoidance and optimal trajectory following.
- There is a practical need to include coordination in multi-vehicle multi-goal trajectory planning.



Faigl, J., Váňa, P., and Pěnička, R.: Multi-Vehicle Close Enough Orienteering Problem with Bézier Curves for Multi-Rotor Aerial Vehicles. ICRA 2019, pp. 3039–3044.

Jan Faigl, 2020

Summary of the Lecture



Jan Faigl, 2020

B4M36UIR - Lecture 07: Data Collection with Dubins Vehicles

67 / 69

Summary

- Data collection planning with curvature-constrained paths/trajectories
 - The Traveling Salesman Problem (TSP) and Orienteering Problem (OP) with Dubins Vehicle, i.e., DTSP and DOP.
 - It is a combination of the combinatorial and continuous (determining optimal headings) optimization.
 - The continuous part can be solved using **Dubins Touring Problem** (DTP).
 - Using a solution of the Dubins Interval Problem (DIP) we can establish tight lower bound of the DTP and DTSP with a particular sequence of visits.
 - The problems can be further extended to DTSP with Neighborhoods (DTSPN) and OP with Neighborhoods (DOPN), and its Close Enough variants.
- The key ideas of the presented problems and approaches are as follows.
 - Consider proper assumptions that fits the original problem being solved.
 - Suitability of the vehicle model, requirements on the solution quality, and benefit of optimal or computationally demanding solutions.
 - Employing lower bound based on "a bit different problem" such as the DIP and GDIP, to find high quality solutions, even using decoupled approaches.
 - Challenging problems with continuous optimization can be addressed by decoupled and sampling-based approaches.
 - Be aware that the optimal solutions found for discretized problems, e.g., using ILP or combinatorial solvers, are not optimal solutions of the original (continuous) problem!



Topics Discussed

- Dubins vehicles and planning Dubins maneuvers
- Dubins Interval Problem (DIP)
- Dubins Touring Problem (DTP)
- Dubins Traveling Salesman Problem (DTSP) and Dubins Traveling Salesman with Neighborhoods (DTSPN)
 - Decoupled approaches Alternating Algorithm
 - Sampling-based approaches GATSP
- Generalized Dubins Interval Problem (GDIP)

(lower bound estimation to the DTSPN)

(lower bound estimation to the DTP, DTSP)

- Dubins Orienteering Problem (OP) and Dubins Orienteering Problem with Neighborhoods (DOPN)
- Data collection and surveillance planning in 3D
- Next: Sampling-based motion planning



Jan Faigl, 2020