Data Collection Planning with Curvature-Constrained Vehicles

Dubins Traveling Salesman Problem with Neighborhoods (DTSPN) and

Dubins Orienteering Problem with Neighborhoods (DOPN)

Jan Faigl

Department of Computer Science

Faculty of Electrical Engineering Czech Technical University in Prague

Lecture 06

B4M36UIR - Artificial Intelligence in Robotics

Jan Faigl, 2019 **Dubins Vehicle and Dubins Planning** B4M36UIR - Lecture 06: Data Collection with Dubins Vehicles

1 / 69

B4M36UIR - Lecture 06: Data Collection with Dubins Vehicles

Dubins Orienteering Problem with Neighborhoods

Planning in 3D – Examples and Motivations

Dubins Vehicle and Dubins Planning

Jan Faigl, 2019

Overview of the Lecture

■ Part 1 – Data Collection Planning – Aerial Surveillance Missions

Dubins Traveling Salesman Problem with Neighborhoods

Dubins Vehicle and Dubins Planning

Dubins Traveling Salesman Problem

Dubins Touring Problem (DTP)

Dubins Orienteering Problem

Planning in 3D

Motivation – Surveillance Missions with Aerial Vehicles

■ Provide curvature-constrained path to collect the most valuable measurements with shortest possible path/time or under limited travel budget



- Formulated as routing problems with Dubins vehicle
 - Dubins Traveling Salesman Problem with Neighborhoods
 - Dubins Orienteering Problem with Neighborhoods

Part I

Part 1 – Data Collection Planning – Aerial Surveillance Missions

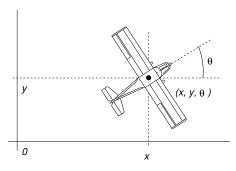
Dubins Vehicle

- Non-holonomic vehicle such as car-like or aircraft can be modeled as the Dubins vehicle
 - Constant forward velocity
 - Limited minimal turning radius ρ
 - Vehicle state is represented by a triplet $q = (x, y, \theta)$, where
 - Position is $(x, y) \in \mathbb{R}^2$, vehicle heading is $\theta \in \mathbb{S}^2$, and thus $q \in SE(2)$

The vehicle motion can be described by the equation

$$\begin{bmatrix} \dot{x} \\ \dot{y} \\ \dot{\theta} \end{bmatrix} = v \begin{bmatrix} \cos \theta \\ \sin \theta \\ \frac{u}{\rho} \end{bmatrix}, \quad |u| \le 1,$$

where u is the control input



Jan Faigl, 2019

B4M36UIR - Lecture 06: Data Collection with Dubins Vehicles

B4M36UIR - Lecture 06: Data Collection with Dubins Vehicles

Dubins Vehicle and Dubins Planning

Jan Faigl, 2019

Dubins Vehicle and Dubins Planning

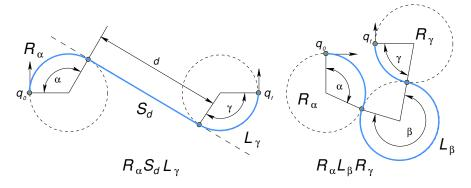
Parametrization of Dubins Maneuvers

Parametrization of each trajectory phase:

$$\{L_{\alpha}R_{\beta}L_{\gamma}, R_{\alpha}L_{\beta}R_{\gamma}, L_{\alpha}S_{d}L_{\gamma}, L_{\alpha}S_{d}R_{\gamma}, R_{\alpha}S_{d}L_{\gamma}, R_{\alpha}S_{d}R_{\gamma}\}$$

for
$$\alpha \in [0, 2\pi)$$
, $\beta \in (\pi, 2\pi)$, $d \ge 0$

Notice the prescribed orientation at q_0 and q_f .



Optimal Maneuvers for Dubins Vehicle

- For two states $q_1 \in SE(2)$ and $q_2 \in SE(2)$ in the environment without obstacles $W = \mathbb{R}^2$, the optimal path connecting q_1 with q_2 can be characterized as one of two main types
 - CCC type: LRL, RLR;
 - CSC type: LSL, LSR, RSL, RSR;

where S - straight line arc, C - circular arc oriented to left (L) or right (R) L. E. Dubins (1957) - American Journal of Mathematics

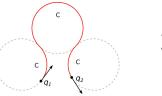
- The optimal paths are called **Dubins maneuvers**:
 - Constant velocity: v(t) = v and turning radius ρ
 - Six types of trajectories connecting any configuration in SE(2)


without obstacles

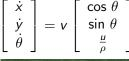
 \blacksquare The control u is according to C and S type one of three possible values $u \in \{-1, 0, 1\}$

Dubins (Multi-Goal) Path

- \blacksquare Minimal turning radius ρ
- Constant forward velocity v
- State of the Dubins vehicle is $q = (x, y, \theta)$, $q \in SE(2), (x, y) \in \mathbb{R}^2 \text{ and } \theta \in \mathbb{S}^1$









Smooth Dubins path connecting a sequence of locations is also suitable for multi-rotor aerial vehicle


• Optimal path connecting $q_1 \in SE(2)$ and $q_2 \in SE(2)$ consists only of straight line arcs and arcs with the maximal curvature, i.e., two types of maneuvers CCC and CSC and the solution can be found analytically (Dubins, 1957)

The main difficulty is to determine the vehicle headings for a given sequence of waypoints

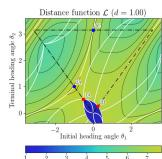
Difficulty of Dubins Vehicle in the Solution of the TSP

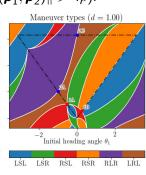
■ For the minimal turning radius ρ , the **optimal path** connecting $\mathbf{q}_1 \in SE(2)$ and $\mathbf{q}_2 \in SE(2)$ can be found analytically.

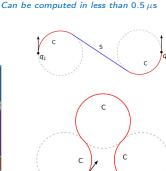
L. E. Dubins (1957) – American Journal of Mathematics



- Two types of optimal Dubins maneuvers: CSC and CCC
- lacksquare The length of the optimal maneuver ${\cal L}$
 - has a closed-form solution;
 - is piecewise-continuous function;
 - (continuous for $\|(\boldsymbol{p}_1,\boldsymbol{p}_2)\| > 4\rho$).









B4M36UIR - Lecture 06: Data Collection with Dubins Vehicles

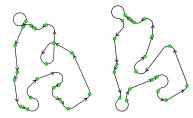
10 / 6

DTP DTSP DTSPN DOP DOPN Planning in 3D

Challenges of the Dubins Traveling Salesman Problem

- The key difficulty of the DTSP is that the path length mutually depends on
 - Order of the visits to the locations
 - Headings at the target locations

We need the sequence to determine headings, but headings may influence the sequence



Two fundamental approaches can be found in literature

■ Decoupled approach based on a given sequence of the locations

E.g., found by a solution of the Euclidean TSP

■ Sampling-based approach with sampling of the headings at the locations into discrete sets of values and considering the problem as the variant of the Generalized TSP

Besides, further approaches are

- Genetic and memetic techniques (evolutionary algorithms)
- Unsupervised learning based approaches

Dubins Traveling Salesman Problem (DTSP)

- Determine (closed) shortest Dubins path visiting each $\mathbf{p}_i \in \mathbb{R}^2$ of the given set of n locations $P = \{\mathbf{p}_1, \dots, \mathbf{p}_n\}$.
- 1. Permutation $\Sigma = (\sigma_1, \dots, \sigma_n)$ of visits (sequencing). *Combinatorial optimization*
- 2. Headings $\Theta = \{\theta_{\sigma_1}, \theta_{\sigma_2}, \dots, \theta_{\sigma_n}\}, \ \theta_i \in [0, 2\pi),$ for $\mathbf{p}_{\sigma_i} \in P$. Continuous optimization
- DTSP is an optimization problem over all possible sequences Σ and headings Θ at the states $(\boldsymbol{q}_{\sigma_1}, \boldsymbol{q}_{\sigma_2}, \ldots, \boldsymbol{q}_{\sigma_n})$ such that $\boldsymbol{q}_{\sigma_i} = (\boldsymbol{p}_{\sigma_i}, \theta_{\sigma_i}), \ \boldsymbol{p}_{\sigma_i} \in P$

minimize
$$\Sigma_{,\Theta}$$

$$\sum_{i=1}^{n-1} \mathcal{L}(\boldsymbol{q}_{\sigma_i}, \boldsymbol{q}_{\sigma_{i+1}}) + \mathcal{L}(\boldsymbol{q}_{\sigma_n}, \boldsymbol{q}_{\sigma_1})$$
 subject to $\boldsymbol{q}_i = (\boldsymbol{p}_i, \theta_i) \ i = 1, \dots, n,$

where $\mathcal{L}(\boldsymbol{q}_{\sigma_i}, \boldsymbol{q}_{\sigma_j})$ is the length of Dubins path between $\boldsymbol{q}_{\sigma_i}$ and $\boldsymbol{q}_{\sigma_i}$.



B4M36UIR - Lecture 06: Data Collection with Dubins Vehicles

DI----!-- !-- 2D

Dubins Vehicle and Dubins Planning

TP DT

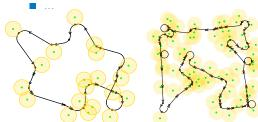
SP DTS

PN

DOPN Plani

Existing Approaches to the DTSP(N)

- Heuristic (decoupled & evolutionary) approaches
 - Savla et al., 2005
 - Ma and Castanon, 2006
 - Macharet et al., 2011
 - Macharet et al., 2012
 - Ny et al., 2012
 - Yu and Hang, 2012
 - Macharet et al., 2013
 - Zhant et al., 2014
 - Macharet and Campost, 2014
 - Váňa and Faigl, 2015
 - Isaiah and Shima, 2015



- Sampling-based approaches
 - Obermeyer, 2009
 - Oberlin et al., 2010
 - Macharet et al., 2016
- Convex optimization
 - (Only if the locations are far enough)
 - Goac et al., 2013
- Lower bound for the DTSP
 - Dubins Interval Problem (DIP)
 - Manyam et al., 2016
 - DIP-based inform sampling
 - Váňa and Faigl, 2017

■ Lower bound for the DTSPN

- Using Generalized DIP (GDIP)
- Váňa and Faigl, 2018

Planning with Dubins Vehicle – Summary

- The optimal path connecting two configurations can be found analytically E.g., for UAVs that usually operates in environment without obstacles
- The Dubins maneuvers can also be used in randomized-sampling based motion planners, such as RRT, in the control based sampling
- Dubins vehicle model can be considered in the multi-goal path planning
 - Surveillance, inspection or monitoring missions to periodically visits given target locations (areas)
- **Dubins Touring Problem (DTP)**

Given a sequence of locations, what is the shortest path visting the locations, i.e., what are the headings of the vehicle at the locations

■ Dubins Traveling Salesman Problem (DTSP)

Given a set of locations, what is the shortest Dubins path that visits each location exactly once and returns to the origin location

■ Dubins Orienteering Problem (DOP)

Given a set of locations, each with associated reward, what is the Dubins path visiting the most rewarding locations and not exceeding the given travel budget

Jan Faigl, 2019

B4M36UIR - Lecture 06: Data Collection with Dubins Vehicles

14 / 69

B4M36UIR - Lecture 06: Data Collection with Dubins Vehicles

 $\mathcal{L}(\mathcal{T},P) = \sum_{i=1}^{n-1} \mathcal{L}(q_i,q_{i+1}) + \mathcal{L}(q_n,q_1)$

 $q_i = (p_i, \theta_i), \ \theta_i \in [0, 2\pi), \ p_i \in P$

Dubins Vehicle and Dubins Planning

Dubins Vehicle and Dubins Planning

Jan Faigl, 2019

■ For a sequence of the *n* waypoint locations $P = (p_1, \dots, p_n), p_i \in \mathbb{R}^2$, the

where $\mathcal{L}(q_i, q_i)$ is the length of the Dubins maneuver connecting q_i with q_i

■ The term $\mathcal{L}(q_n, q_1)$ is for possibly closed tour that can be for example requested

■ In some cases, it may be suitable to relax the heading at the first/last locations

Dubins Touring Problem (DTP) stands to determine the optimal headings


On the other, the DTP can also be utilized for open paths such as solutions of the

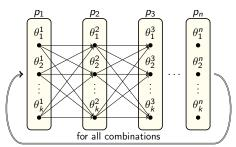
Sampling-based Solution of the DTP

■ For a closed sequence of the waypoint locations

$$P=(p_1,\ldots,p_n)$$

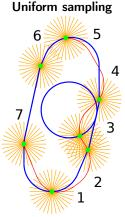
■ We can sample possible heading values at each location i into a discrete set of k headings, i.e., $\Theta^i = \{\theta^i_1, \dots, \theta^i_{k}\}$ and create a graph of all possible Dubins maneuvers





- For a set of heading samples, the optimal solution can be found by a forward search of the graph in $O(nk^3)$ For open sequence we do not need to evalute all possible initial headings, and the complexity is $O(nk^2)$
- The key is to determined the most suitable heading samples per each waypoint

Example of Heading Sampling – Uniform vs. Informed



Dubins Touring Problem - DTP

subject to

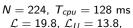
■ The DTP is a continuous optimization problem

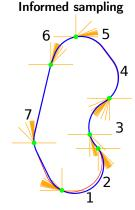
in the TSP with Dubins vehicle, a.k.a. DTSP

in finding closed tours (i.e., solving DTSP)

OP with Dubins vehicle

 $T = \{\theta_1, \dots, \theta_n\}$ at the waypoints q_i such that



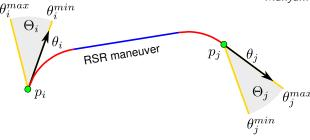


- N = 128, $T_{cpu} = 76$ ms $\mathcal{L} = 14.4, \ \mathcal{L}_{U} = 14.2,$
- N is the total number of samples, i.e., 32 samples per waypoint for uniform sampling
- \mathcal{L} is the length of the tour (blue) and \mathcal{L}_U is the lower bound (red) determined as a solution of the **Dubins Interval Problem (DIP)**

Dubins Interval Problem (DIP)

- Dubins Interval Problem (DIP) is a generalization of Dubins maneuvers to the shortest path connecting two points p_i and p_i
- In the DIP, the leaving interval Θ_i at p_i and the arrival interval Θ_i at p_i are consider (not a single heading value)
- The optimal solution can be found analytically

Manyam et al. (2015)



- Solution of the DIP is a tight lower bound for the DTP
- Solution of the DIP is not a feasible solution of the DTP Notice, for $\Theta_i = \Theta_i = \langle 0, 2\pi \rangle$ the optimal maneuver for DIP is a straight line segment

Jan Faigl, 2019

B4M36UIR - Lecture 06: Data Collection with Dubins Vehicles

19 / 69

Jan Faigl, 2019

B4M36UIR - Lecture 06: Data Collection with Dubins Vehicles

Manyam and Rathinam, 2015

Dubins Vehicle and Dubins Planning

Dubins Vehicle and Dubins Planning

vides a tight lower bound of the DTP

Lower Bound of the DTP

by the solution of the associated DIP

• For a discrete set of heading intervals $\mathcal{H} = \{H_1, \dots, H_n\}$, where $H_i = \{\Theta_i^1, \Theta_i^2, \dots, \Theta_i^{k_i}\}$, a similar graph as for the

■ The forward search of the graph with dense samples pro-

DTP can be constructed with the edge cost determined

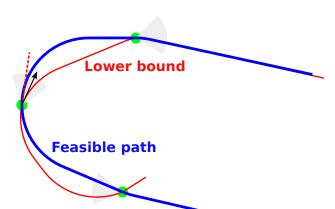
 Θ_n^2

 $\Theta_n^{k_n}$

Lower Bound and Feasible Solution of the DTP

■ The arrival and departure angles may not be the same

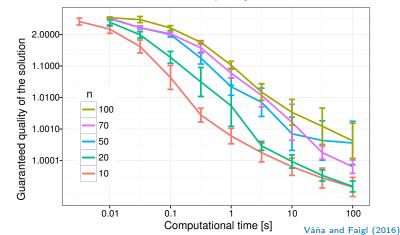
The lower bound solution is not a feasible solution of the DTP



■ DTP solution – use any particular heading of each interval in the lower bound solution

The DIP-based Sampling of Headings in the DTP

- Using heading intervals for a sequence of waypoints and a solution of the DIP, we can determine lower bound of the DTP using the forward search graph as for the DTP
- The ratio between the lower bound and feasible solution of the DTP provides an estimation of the solution quality



Iteratively-Refined Informed Sampling (IRIS) of Headings in the Solution of the DTP

- Iterative refinement of the heading intervals Algorithm 1: Iterative Informed Sampling-based DTP \mathcal{H} up to the angular resolution ϵ_{rea}
- The angular resolution is gradually decreased for the most promising intervals
- refineDTP divide the intervals of the $\mathcal{H} \leftarrow \text{createIntervals}(P, \epsilon)$ lower bound solution
- solveDTP solve DTP using the heading while $\epsilon > \epsilon_{reg}$ and $\mathcal{L}_U/\mathcal{L}_L > \alpha_{reg}$ do from the refined intervals

```
Vstup: P - Target locations to be visited
Vstup: \epsilon_{reg} - Requested angular resolution
Vstup: \alpha_{reg} - Requested quality of the solution
Výstup: T – A tour visiting the targets
               // initial angular resolution:
                      // init lower bound:
\mathcal{L}_U \leftarrow \infty
                      // init upper bound;
```

 $(\mathcal{H}, \mathcal{L}_I) \leftarrow \text{refineDTP}(\mathcal{P}, \epsilon, \mathcal{H});$ $(T, \mathcal{L}_U) \leftarrow \text{solveDTP}(\mathcal{P}, \mathcal{H});$ end return T;

- It simultaneously provides feasible and lower bound solutions of the DTP The lower bound provides a tight estimation of the solution quality
- The first solution is provided very quickly any-time algorithm

Jan Faigl, 2019 **Dubins Vehicle and Dubins Planning** Planning in 3D

B4M36UIR - Lecture 06: Data Collection with Dubins Vehicles

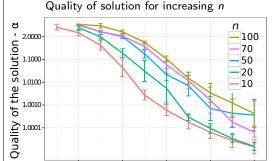
Jan Faigl, 2019 **Dubins Vehicle and Dubins Planning**

B4M36UIR – Lecture 06: Data Collection with Dubins Vel

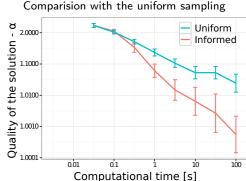
DOPN

Results and Comparison with Uniform Sampling

- Random instances of the DTSP with a sequence of visits to the targets determined as a solution of the Euclidean TSP
- The waypoints placed in a squared bounding box with the side s = $(\rho\sqrt{n})/d$ for the $\rho=1$ and density d=0.5It matters on the density of targets!

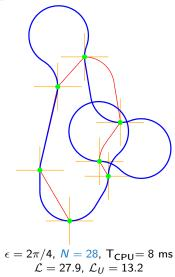


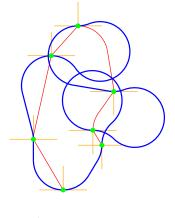
Computational time [s]



- The informed sampling-based approach provides solutions up to 0.01% from the optima
- A solution of the DTP is a fundamental bulding block for routing problems with **Dubins vehicle**

Uniform vs Informed Sampling





$$\epsilon = 2\pi/4$$
, $N = 21$, $T_{CPU} = 8$ ms $\mathcal{L} = 29.9$, $\mathcal{L}_U = 13.2$

Dubins Traveling Salesman Problem (DTSP)

- 1. Determine a closed shortest Dubins path visiting each location $p_i \in P$ of the given set of nlocations $P = \{p_1, \dots, p_n\}, p_i \in \mathbb{R}^2$
- 2. Permutation $\Sigma = (\sigma_1, \dots, \sigma_n)$ of visits Sequencing part of the problem
- 3. Headings $\Theta = \{\theta_{\sigma_1}, \theta_{\sigma_2}, \dots, \theta_{\sigma_n}\}$ for $p_{\sigma_i} \in P$
- **DTSP** is an optimization problem over all possible permutations Σ and **headings** Θ in the states $(q_{\sigma_1}, q_{\sigma_2}, \dots, q_{\sigma_n})$ such that $q_{\sigma_i} = (p_{\sigma_i}, \theta_{\sigma_i})$

minimize
$$\Sigma,\Theta$$

$$\sum_{i=1}^{n-1} \mathcal{L}(q_{\sigma_i},q_{\sigma_{i+1}}) + \mathcal{L}(q_{\sigma_n},q_{\sigma_1}) \quad (1)$$

subject to
$$q_i = (p_i, \theta_i) \ i = 1, \dots, n,$$
 (2)

where $\mathcal{L}(q_{\sigma_i}, q_{\sigma_i})$ is the length of Dubins path between q_{σ_i} and q_{σ_i}

Dubins Vehicle and Dubins Planning DTP DTSP DTSPN DOP DOPN Planning in 3D Dubins Vehicle and Dubins Planning DTP DTSP DTSPN DOP DOPN Planning in

Decoupled Solution of the DTSP - Alternating Algorithm

Alternating Algorithm (AA) provides a solution of the DTSP for an even number of targets *n*

Savla et al. (2005)

1. Solve the related Euclidean TSP

Relaxed motion constraints

- Establish headings for even edges using straight line segments
- 3. Determine optimal maneuvers for odd edges using the analytical form for Dubins maneuvers

 Headings are known

 p_{6} p_{5} Solution of the ETSP p_{4} p_{3}

Courtesy of P. Váňa

DTSP with the Given Sequence of the Visits to the Targets

- lacksquare If the sequence of the visits Σ to the target locations is given
- the problem is to determine the optimal heading at each location
- and the problem becomes the Dubins Touring Problem (DTP)

 Váňa and Faigl (2016)
- Let for each location $g_i \in G$ sample possible heading to k values, i.e., for each g_i the set of headings be $h_i = \{\theta_1^1, \dots, \theta_1^k\}$.
- $lue{}$ Since Σ is given, we can construct a graph connecting two consecutive locations in the sequence by all possible headings
- For such a graph and particular headings $\{h_1, \ldots, h_n\}$, we can find an optimal headings and thus, the optimal solution of the DTP.

Jan Faigl, 2019

B4M36UIR - Lecture 06: Data Collection with Dubins Vehicles

28 / 69

B4M36UIR - Lecture 06: Data Collection with Dubins Vehicles

20 / 60

Dubins Vehicle and Dubins Planning

717 01

DTSPI

P DOPN

Planning in 3D

Dubins Vehicle and Dubins Planning

Jan Faigl, 2019

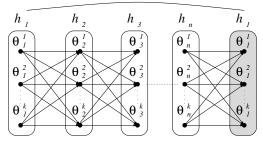
DTSP

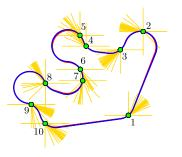
TSPN DOF

N Plannin

DTSP as a Solution of the DTP

The first layer is duplicated layer to support the forward search method





- The edge cost corresponds to the length of Dubins maneuver
- Better solution of the DTP can be found for more samples, which will also improve the DTSP but only for the given sequence

Two questions arise for a practical solution of the DTP

■ How to sample the headings? Since more samples makes finding solution more demanding

We need to sample the headings in a "smart" way, i.e., guided sampling using lower bound of the DTP

■ What is the solution quality? Is there a tight lower bound?

Yes, the lower bound can be computed as a solution of the Dubins Interval Problem (DIP)

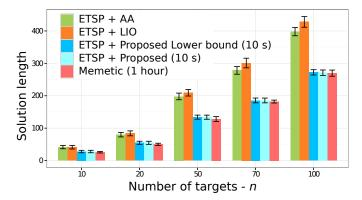
DTP Solver in Solution of the DTSP

■ The solution of the DTP can be used to solve DTSP for the given sequence of the waypoints

E.g., determined as a solution of the Euclidean TSP as in the Alternating Algorithm

Comparision with the Alternating Algorithm (AA), Local Iterative Optimization (LIO), and Memetic algorithm

AA - Savla et al., 2005, LIO - Váňa & Faigl, 2015, Memetic - Zhang et al. 2014



DTSP - Sampling-based Approach

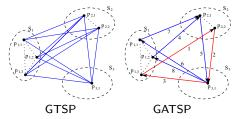
Sampled heading values can be directly utilized to find the sequence as a solution of the Generalized Traveling Salesman Problem (GTSP)

Notice For Dubins vehicle, it is the Generalized Asymmetric TSP (GATSP)

The problem is to determine a shortest tour in a graph that visits all specified subsets of the graph's vertices

> The TSP is a special case of the GTSP when each subset to be visited consists just a single vertex.

- GATSP → ATSP Noon and Bean (1991)
- ATSP can be solved by LKH
- ATSP → TSP, which can be solved optimally, e.g., by Concorde



Jan Faigl, 2019

B4M36UIR - Lecture 06: Data Collection with Dubins Vehicles

B4M36UIR - Lecture 06: Data Collection with Dubins Vehicles

Dubins Vehicle and Dubins Planning

Dubins Vehicle and Dubins Planning

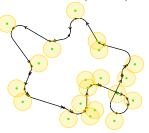
DTSPN – Approches and Examples of Solution

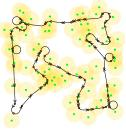
- Similarly to the DTSP, also DTSPN can be addressed by
 - Decoupled approaches for which a sequence of visits to the regions can be found as a solution of the ETSP(N)
 - Sampling-based approaches and formulation as the GATSP
 - Clusters of sampled waypoint locations each with sampled possible heading values
 - Soft-computing techniques such as memetic algorithms
 - Unsupervised learning techniques

Váňa and Faigl (IROS 2015), Faigl and Váňa (ICANN 2016, IJCNN 2017)

Similarly to the lower bound of the DTSP based on the Dubins Interval Problem (DIP) a lower bound for the DTSPN can be computed using Generalized DIP (GDIP)







Dubins Traveling Salesman Problem with Neighborhoods

- In surveillance planning, it may be required to visit a set of target regions $\boldsymbol{G} = \{R_1, \dots, R_n\}$ by the Dubins vehicle
- Then, for each target region R_i , we have to determine a particular point of the visit $p_i \in R_i$ and DTSP becomes the **Dubins Traveling** Salesman Problem with Neighborhoods (DTSPN)

In addition to Σ and headings Θ , waypoint locations P have to be determined

■ DTSPN is an optimization problem over all permutations Σ , headings $\Theta = \{\theta_{\sigma_1}, \dots, \theta_{\sigma_n}\}$ and points $P = (p_{\sigma_1}, \dots, p_{\sigma_n})$ for the states $(q_{\sigma_1}, \dots, q_{\sigma_n})$ such that $q_{\sigma_i} = (p_{\sigma_i}, \theta_{\sigma_i})$ and $p_{\sigma_i} \in R_{\sigma_i}$:

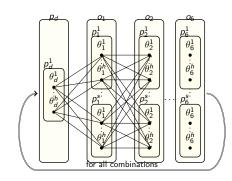
$$minimize_{\Sigma,\Theta,P} \qquad \sum_{i=1}^{n-1} \mathcal{L}(q_{\sigma_i}, q_{\sigma_{i+1}}) + \mathcal{L}(q_{\sigma_n}, q_{\sigma_1}) \tag{3}$$

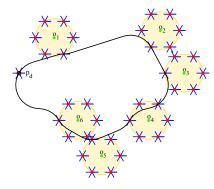
subject to
$$q_i = (p_i, \theta_i), p_i \in R_i \ i = 1, \dots, n$$
 (4)

 $\mathcal{L}(q_{\sigma_i}, q_{\sigma_i})$ is the length of the shortest possible Dubins maneuver connecting the states q_{σ_i} and q_{σ_i}

DTSPN - Decoupled Approach

- 1. Determine a sequence of visits to the *n* target regions as the solution of the ETSP
- 2. Sample possible waypoint locations and for each such a location sample possible heading values, e.g., s locations per each region and h heading per each location
- 3. Construct a search graph and determine a solution in $O(n(sh)^3)$
- 4. An example of the search graph for n = 6, s = 6, and h = 6





Dubins Touring Region Problem (DTRP)

DTSPN - Local Iterative Optimization (LIO)

- Instead of sampling into a discrete set of waypoint locations each with sampled possible headings, we can perform local optimization, e.g., hillclimbing technique
- At each waypoint location p_i , the heading can be $\theta_i \in [0, 2\pi)$
- \blacksquare A waypoint location p_i can be parametrized as a point on the bounday of the respective region R_i , i.e., as a parameter $\alpha \in [0,1)$ measuring a normalized distance on the boundary of R_i
- The multi-variable optimization is treated independenly for each particular variable θ_i and α_i iteratively

```
Algorithm 2: Local Iterative Optimization (LIO) for the DTSPN
Data: Input sequence of the goal regions \boldsymbol{G} = (R_{\sigma_1}, \dots, R_{\sigma_n}), for the permutation \Sigma
Result: Waypoints (q_{\sigma_1}, \ldots, q_n), q_i = (p_i, \theta_i), p_i \in \delta R_i
initialization()
                                          // random assignment of q_i \in \delta R_i;
while global solution is improving do
    for every R_i \in \mathbf{G} do
         \theta_i := \text{optimizeHeadingLocally}(\theta_i);
         \alpha_i := \text{optimizePositionLocally}(\alpha_i)
         q_i := \mathsf{checkLocalMinima}(\alpha_i, \theta_i);
    end
                                                                                           Váňa and Faigl (IROS 2015)
end
```

Jan Faigl, 2019

B4M36UIR - Lecture 06: Data Collection with Dubins Vehicles

39 / 69

Jan Faigl, 2019

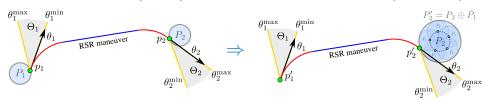
Dubins Vehicle and Dubins Planning

Generalized Dubins Interval Problem (GDIP) and its Optimal Solution

■ Determine the shortest Dubins maneuver connecting P_i and P_j given the angle intervals $\theta_i \in [\theta_i^{min}, \theta_i^{max}]$ and $\theta_i \in [\theta_i^{min}, \theta_i^{max}]$

Full problem (GDIP)

One-side version (OS-GDIP)

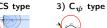


Optimal solution – Closed-form expressions for (1–6) and convex optimization (7)



Jan Faigl, 2019











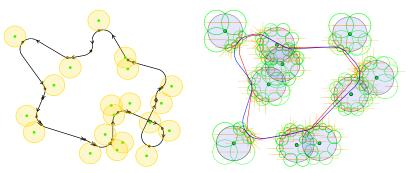
Average computational time					
Problem	Time $[\mu s]$	Ratio			
Dubins maneuver	0.4	1.0			
DIP	1.1	3.0			
GDIP	5.4	14.5			
https://github.com/comrob/gdip					

■ Váňa and Faigl: Optimal Solution of the Generalized Dubins Interval Problem, RSS 2018, best student paper finalist.

B4M36UIR - Lecture 06: Data Collection with Dubins Vehicles

Lower Bound for the DTSP with Neighborhoods Generalized Dubins Interval Problem

- In the DTSPN, we need to determined not only the headings, but the waypoint locations themselves
- Dubins Interval Problem is not sufficient to provide tight lower-bound



- Generalized Dubins Interval Problem (GDIP) can be utilized for the DTSPN similarly as the DIP for the DTSP
- Váňa and Faigl: Optimal Solution of the Generalized Dubins Interval Problem, RSS 2018, best student paper finalist

Jan Faigl, 2019

Resolution: 4

B4M36UIR - Lecture 06: Data Collection with Dubins Vehicles

Dubins Vehicle and Dubins Planning

Time: 0.079 s

GDIP-based Informed Sampling for the DTSPN

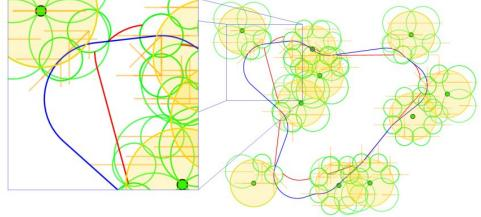
Iterative refinement of the neighborhood samples and heading samples

Gap: 69.3 %

GDIP-based Informed Sampling for the DTSPN

Iterative refinement of the neighborhood samples and heading samples





- Lecture 06: Data Collection with Dubins Vehicles

B4M36UIR - Lecture 06: Data Collection with Dubins Vehicles

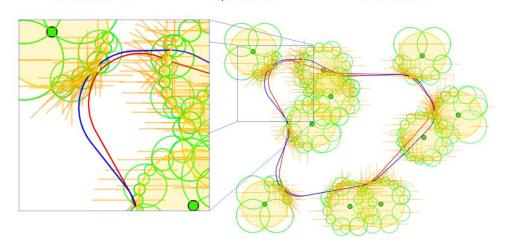
Dubins Vehicle and Dubins Planning

Planning in 3D

GDIP-based Informed Sampling for the DTSPN

■ Iterative refinement of the neighborhood samples and heading samples

Resolution: 32 Gap: 10.7 % Time: 1.292 s



GDIP-based Informed Sampling for the DTSPN

■ Iterative refinement of the neighborhood samples and heading samples

Gap: 19.9 %

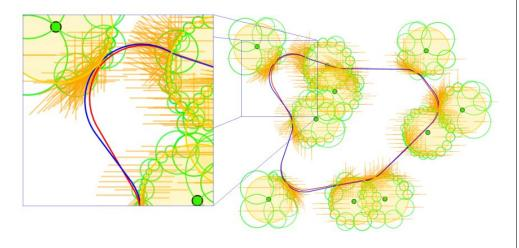
Resolution: 16

Time: 0.552 s

GDIP-based Informed Sampling for the DTSPN

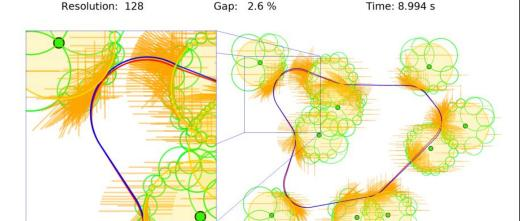
■ Iterative refinement of the neighborhood samples and heading samples

Resolution: 64 Time: 3.183 s



GDIP-based Informed Sampling for the DTSPN

Iterative refinement of the neighborhood samples and heading samples



Jan Faigl, 2019

B4M36UIR - Lecture 06: Data Collection with Dubins Vehicles

45 / 69

B4M36UIR - Lecture 06: Data Collection with Dubins Vehicles

Dubins Vehicle and Dubins Planning

Planning in 3D

Dubins Vehicle and Dubins Planning

Resolution: 256

GDIP-based Informed Sampling for the DTSPN

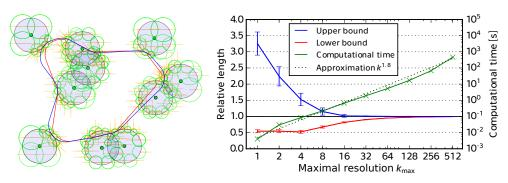
■ Iterative refinement of the neighborhood samples and heading samples

Gap: 1.3 %

Time: 33.474 s

DTSPN - Convergence to the Optimal Solution

■ For a given sequence of visits to the target regions (locations)



- The algorithm scales linearly with the number of locations
- Complexity of the algorithm is approximately $\mathcal{O}(nk^{1.8})$

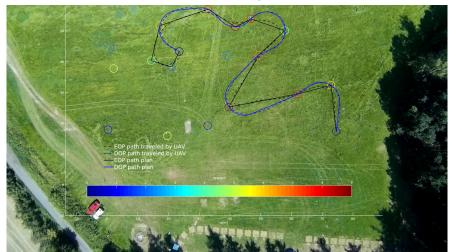
https://github.com/comrob/gdip

■ Váňa and Faigl: Optimal Solution of the Generalized Dubins Interval Problem, RSS 2018, best student paper finalist.

Data Collection / Surveillance Planning with Travel Budget

- Visit the most important targets because of limited travel budget
- The problem can be formulated as the Orienteering Problem with Dubins vehicle, a.k.a. Dubins Orienteering Problem (DOP)

Robert Pěnička, Jan Faigl, Petr Váňa and Martin Saska, RA-L 2017



Dubins Orienteering Problem

- Curvature-constrained data collection path respecting Dubins vehicle model with the minimal turning radius ρ and constant forward velocity v
- The path is a sequence of waypoints $q_i \in SE(2)$, $q = (s, \theta)$, $\theta \in \mathbb{S}^1$.
- In addition to S_k , k, Σ (OP) determine headings $\Theta = (\theta_{\sigma_1}, \dots, \theta_{\sigma_k})$ such that

$$\begin{array}{ll} \textit{maximize} & R = \sum_{i=1}^k r_{\sigma_i} \\ \\ \textit{subject to} & \sum_{i=2}^k \mathcal{L}(q_{\sigma_{i-1}}, q_{\sigma_i}) \leq T_{\textit{max}}, \\ q_{\sigma_i} = (s_{\sigma_i}, \theta_{\sigma_i}), s_{\sigma_i} \in S, \theta_{\sigma_i} \in \mathbb{S} \\ s_{\sigma_1} = s_1, s_{\sigma_k} = s_n \end{array}$$

The problem combines discrete combinatorial optimization (OP) with the continuous optimization for determining the vehicle headings

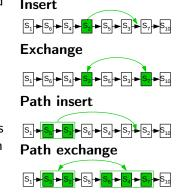
Jan Faigl, 2019 B4M36UIR - Lecture 06: Data Collection with Dubins Vehicles

Dubins Vehicle and Dubins Planning

Planning in 3D

Variable Neighborhood Search (VNS) for the DOP

- The solution is the first k locations of the sequence of all target locations satisfying T_{max} VNS for the OP - Sevkli, Z. et al. (2006)
- It is an improving heuristics, i.e., an initial solution has to be provided
- A set of predefined neighborhoods are explored to find a better solution
- Shake explores the configuration space and escape from a local minima using
 - Insert moves one random element
 - **Exchange** exchanges two random elements
- Local Search optimizes the solution
 - Path insert moves a random sub-sequence
 - Path exchange exchanges two random sub-sequences
- **Randomized VNS** examines only n^2 changes in the Local Search procedure in each iteration



Variable Neighborhood Search (VNS)

Variable Neighborhood Search (VNS) is a general metaheuristic for combinatorial optimization (routing problems)

Hansen, P. and Mladenović, N. (2001): Variable neighborhood search: Principles and applications. European Journal of Operational Research.

- The VNS is based on shake and local search procedures
 - Shake procedure aims to escape from local optima by changing the solution within the neighborhoods $N_{1,...,k_{max}}$

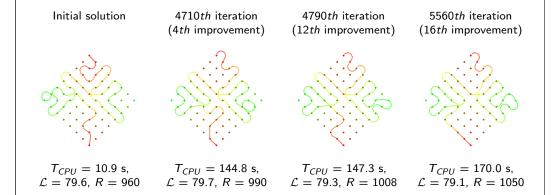
The neighborhoods are particular operators

■ Local search procedure searches fully specific neighborhoods of the solution using I_{max} predefined operators

Jan Faigl, 2019 B4M36UIR - Lecture 06: Data Collection with Dubins Vehicles

Dubins Vehicle and Dubins Planning

Evolution of the VNS Solution to the DOP



50 / 69

Possible Solutions of the Dubins Orienteering Problem

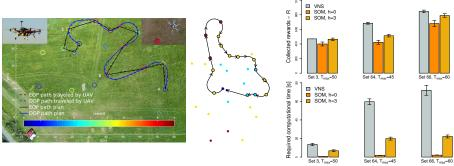
- 1. Solve the Euclidean OP (EOP) and then determine Dubins path

 The final path may exceed the budget and the vehicle can miss the locations because of motion control
- 2. Directly solve the **Dubins Orienteering Problem (DOP)**, e.g.,
 - Sample possible heading values and use Variable Neighborhood Search (VNS)

Pěnička, Faigl, Váňa, Saska (RA-L 2017)

■ Unsupervised learning based on Self-Organizing Maps (SOM)

Faigl (WSOM+ 2017)



VNS-based approach provides better solutions than SOM, but it tends to be more computationally demanding

Jan Faigl, 2019

B4M36UIR - Lecture 06: Data Collection with Dubins Vehicles

54 / 69

Dubins Vehicle and Dubins Planning

P DT

SP

DOP

N I

Planning in 3D

Variable Neighborhoods Search (VNS) for the DOPN

Algorithm 3: VNS based method for the DOPN **Input**: S – Set of the target locations Input: T_{max} - Maximal allowed budget : o - Initial number of position waypoints for each : m - Initial number of heading values for each : r_i - Local waypoint improvement ratio : Imax - Maximal neighborhood number Output: P - Found data collecting path $S_r \leftarrow \text{getReachableLocations}(S, T_{max})$ $P \leftarrow \text{createInitialPath}(S_r, T_{max})$ // greedy while Stopping condition is not met do while $l \leq l_{max}$ do $P' \leftarrow \operatorname{shake}(P, I)$ $P'' \leftarrow localSearch(P', I, r_i)$ if $\mathcal{L}_d(P'') \leq T_{max}$ and [[R(P'') > R(P)] or [R(P'') == (P) and $\mathcal{L}_d(P'') < \mathcal{L}_d(P)\mathcal{L}_d(P'')$]] then else end end end

The particular *I* for the individual operators of the **shake** procedure are:

- Waypoint Shake (I = 1)
- **Path Move** (*l* = 2)
- Path Exchange (/ = 3)

The local search procedure consists of three operators and the particular / for the individual operators of the local search procedure are:

- Waypoint Improvement (l=1)
- One Point Move (l=2)
- One Point Exchange (I = 3)

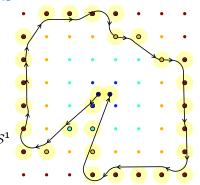
Pěnička, R., Faigl, J., Saska, M., Váňa, P. (2017)

Dubins Orienteering Problem with Neighborhoods

- Curvature-constrained path respecting Dubins vehicle model
- lacksquare Each waypoint consists of location $p\in\mathbb{R}^2$ and the heading $heta\in\mathbb{S}^1$
- In addition to S_k , k, Σ determine locations

$$P_k = (p_{\sigma_1}, \dots, p_{\sigma_k})$$
 and headings $\Theta = (\theta_{\sigma_1}, \dots, \theta_{\sigma_k})$ such that

$$\begin{array}{ll} \underset{k, S_k, \Sigma}{\textit{maximize}} & R = \sum_{i=1}^k r_{\sigma_i} \\ \\ \textit{subject to} & \sum_{i=2}^k \mathcal{L}(q_{\sigma_{i-1}}, q_{\sigma_i}) \leq T_{\textit{max}}, \\ q_{\sigma_i} = (p_{\sigma_i}, \theta_{\sigma_i}), p_{\sigma_i} \in \mathbb{R}^2, \theta_{\sigma_i} \in \mathcal{S}^1 \\ ||p_{\sigma_i}, s_{\sigma_i}|| \leq \delta, s_{\sigma_i} \in S_k \end{array}$$



We need to solve the continuous optimization for determining the vehicle heading at each waypoint and the waypoint locations $P_k = \{p_{\sigma_1}, \dots, p_{\sigma_k}\}, \ p_{\sigma_i} \in \mathbb{R}^2$

Jan Faigl, 2019

B4M36UIR - Lecture 06: Data Collection with Dubins Vehicles

30 / 0

Dubins Vehicle and Dubins Planning

DTP

DTSP

DTSPN

DOPN

Planning in 3D

VNS for DOPN – Example of the Shake Operators

Comparision of the DOPN Solvers

• VNS-based DOPN solver with s = 16 sampled waypoint locations per sensor and h = 16 heading samples per waypoint location

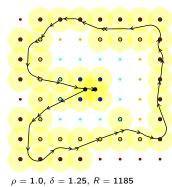
Pěnička, Faigl, et al. (ICUAS 2017)

■ SOM-based DOPN solver with h = 3

Faigl, Pěnička (IROS 2017)

 Aggregate results using average relative percentage error (ARPE) and relative percentage error (RPE) to the reference (best found) solution

Problem set	VNS-based		SOM-based $(h = 3)$		
	ARPE	T_{cpu}^* [s]	RPE	ARPE	T _{cpu} [s]
Set 3, $\delta = 0.0$	1.0	1,178.9	3.6	7.4	7.0
Set 3, $\delta=$ 0.5	0.9	13,273.3	6.6	10.6	7.9
Set 3, $\delta=1.0$	0.5	13,304.4	5.5	9.2	8.3
Set 64, $\delta=0.0$	1.9	5,272.2	17.4	23.8	17.9
Set 64, $\delta=$ 0.5	2.8	13,595.6	18.7	24.2	20.2
Set 64, $\delta=1.0$	1.3	13,792.3	9.9	15.2	22.2
Set 66, $\delta=0.0$	1.5	6,546.6	3.6	9.1	22.9
Set 66, $\delta=$ 0.5	1.4	13,650.1	6.7	11.8	25.5
Set 66, $\delta=1.0$	3.2	13,824.5	16.1	21.3	26.7
*					



The results have been obtained with a grid Xeon CPUs running at 2.2 GHz to 3.4 GHz due to computational requirements.

Jan Faigl, 2019

B4M36UIR - Lecture 06: Data Collection with Dubins Vehicles

59 / 69

Dubins Vehicle and Dubins Planning

Planning in 3D

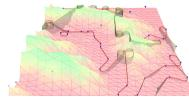
3D Data Collection Planning with Dubins Airplane Model

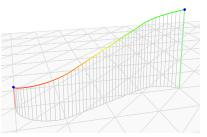
■ Dubins Airplane model describes the vehicle state $q=(p,\theta,\psi), p\in\mathbb{R}^3$ and $\theta, \psi \in \mathbb{S}^1$ as

$$\begin{bmatrix} \dot{x} \\ \dot{y} \\ \dot{z} \\ \dot{\theta} \end{bmatrix} = v \begin{bmatrix} \cos \theta \cdot \cos \psi \\ \sin \theta \cdot \cos \psi \\ \sin \psi \\ u_{\theta} \cdot \rho^{-1} \end{bmatrix}$$
 (5)

Chitsaz, H., LaValle, S.M. (2017)

- Constant forward velocity v, the minimal turning radius ρ , and limited pitch angle, i.e., $\psi \in [\psi_{min}, \psi_{max}]$
 - u_{θ} controls the vehicle heading, $|u_{\theta}| \leq 1$, and v is the forward velocity
- Generation of the 3D trajectory is based on the 2D Dubins maneuver If altitude changes are too high, additional helix segments are inserted

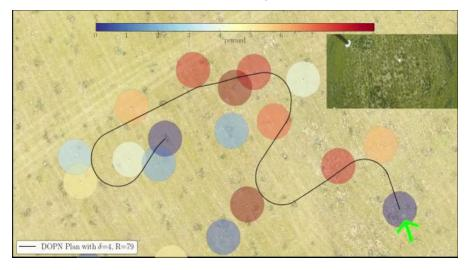




DOPN - Example of Solution and Practical Deployment

VNS-based solution of the DOPN

Robert Pěnička, Jan Faigl, Martin Saska and Petr Váňa, ICUAS 2017



http://mrs.felk.cvut.cz/jint17dopn

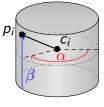
B4M36UIR - Lecture 06: Data Collection with Dubins Vehicles

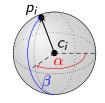
Planning in 3D

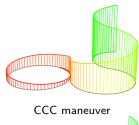
DTSPN in 3D

Dubins Vehicle and Dubins Planning

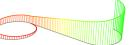
- Using the same principles as for the DTSPN in 2D, we can generalize the approaches for 3D planning using the Dubins Airplane model instead of simple Dubins vehicle
- The regions can be generalized to 3D and the problem can be addressed by decoupled or sampling-based approaches, i.e., using GATSP formulation
- In the case of LIO, we need a parametrization of the possible waypoint location, e.g.,



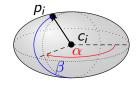




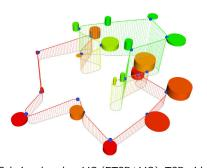




CSC maneuver



Solutions of the 3D-DTSPN



Algorithm 4: LIO-based Solver for 3D-DTSPN

Data: Regions R

Result: Solution represented by \mathcal{Q} and Σ

 $\Sigma \leftarrow \text{getInitialSequence}(\mathcal{R});$

 $Q \leftarrow getInitialSolution(\mathcal{R}, \Sigma);$ while terminal condition do

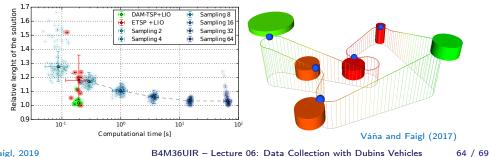
 $Q \leftarrow \text{optimizeHeadings}(Q, \mathcal{R}, \Sigma);$

 $\mathcal{Q} \leftarrow \text{optimizeAlpha}(\mathcal{Q}, \mathcal{R}, \Sigma);$

 $Q \leftarrow \text{optimizeBeta}(Q, \mathcal{R}, \Sigma);$

return Q, Σ ;

Solutions based on LIO (ETSP+LIO), TSP with the travel cost according to Dubins Airplane Model (DAM-TSP+LIO), and sampling-based approach with transformation of the GTSP to the ATSP solved by LKH




Jan Faigl, 2019 **Dubins Vehicle and Dubins Planning**


Planning in 3D

Multi-Vehicle Multi-Goal Planning with Limited Travel Budget -

Curvature-Constrained Team Orienteering Problem (with Neighborhoods)


- Operational time of multi-rotor aerial vehicles is limited and only a subset of locations can be visited
- Planning multi-goal trajectories as a sequence of Bézier curves.





■ Targets are mised in a case of colliding trajectories, because of local collision avoidance and optimal trajectory following.

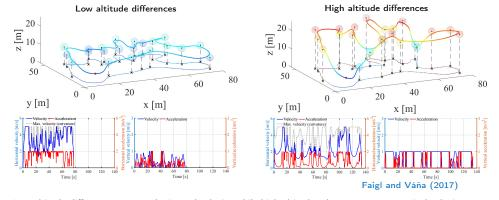
■ There is a practical need to include coordination in multi-vehicle multi-goal trajectory planning.



Faigl, Váňa and Pěnička: Multi-Vehicle Close Enough Orienteering Problem with Bézier Curves for Multi-Rotor Aerial Vehicles. ICRA 2019.

3D Surveillance Planning

- Parametrization of smooth 3D multi-goal trajectory as a sequence of Bézier curves
- Unsupervised learning for the TSPN can be generalized for such trajectories
- During the solution of the sequencing part of the problem, we can determine a velocity profile along the curve and compute the so-called Travel Time Estimation (TTE)
- Bézier curves better fit the limits of the multi-rotor UAVs that are limited by the maximal accelerations and velocities rather than minimal turning radius as for Dubins vehicle



Low altitude differences saturate horizontal velocity while high altitudes changes saturate vertical velocity

Jan Faigl, 2019

B4M36UIR - Lecture 06: Data Collection with Dubins Vehicles

65 / 69

Topics Discussed

Summary of the Lecture

Summary

- Data collection planning with curvature-constrained vehicles
 - The Traveling Salesman Problem (TSP) and Orienteering Problem (OP) with Dubins Vehicle, i.e., DTSP and DOP
 - It is a combination of the combinatorial and continuous (determining optimal headings) optimization
 - The continuous part can be solved using **Dubins Touring Problem** (**DTP**)
 - Using a solution of the <u>Dubins Interval Problem</u> (<u>DIP</u>) we can establish tight lower bound of the <u>DTP</u> and <u>DTSP</u> with a particular sequence of visits
 - The problems can be further extended to DTSP with Neighborhoods (DTSP) and OP with Neighborhoods (DOPN), and its Close Enough variants
- The key ideas of the presented problems and approaches are
 - Consider proper assumptions that fits the original problem being solved
 - Suitability of the vehicle model, requirements on the solution quality, and benefit of optimal or computationally demanding solutions
 - Employing lower bound based on "a bit different problem" such as the DIP and GDIP, to find high quality solutions, even using decoupled approaches
 - Challenging problems with continuous optimization can be addressed by decoupled and sampling-based approaches
 - Be aware that the optimal solutions found for discretized problems, e.g., using ILP or combinatorial solvers, are not optimal solutions of the original (continuous) problem!

Topics Discussed

- Dubins vehicles and planning Dubins maneuvers
- Dubins Interval Problem (DIP)
- Dubins Touring Problem (DTP)
- Dubins Traveling Salesman Problem (DTSP) and Dubins Traveling Salesman with Neighborhoods (DTSPN)
 - Decoupled approaches Alternating Algorithm
 - Sampling-based approaches GATSP
- Dubins Orienteering Problem (OP) and Dubins Orienteering Problem with Neighborhoods (DOPN)
- Data collection and surveillance planning in 3D
- Next: Sampling-based motion planning