Robotic Information Gathering - Exploration of **Unknown Environment**

Jan Faigl

Department of Computer Science

Faculty of Electrical Engineering Czech Technical University in Prague

Lecture 04

B4M36UIR - Artificial Intelligence in Robotics



Jan Faigl, 2020 B4M36UIR - Lecture 04: Robotic Exploration

1 / 47

Part I

Part 1 – Robotic Exploration

Information Theoretic Approaches

Environment Representation

• Frontier Based Exploration

Exploration and Search

Overview of the Lecture



■ Part 1 - Robotic Information Gathering - Robotic Exploration

Robotic Information Gathering and Robotic Exploration

Robotic Information Gathering

Create a model of phenomena by autonomous mobile robots performing measurements in a dynamic unknown environment.




















Jan Faigl, 2020 B4M36UIR - Lecture 04: Robotic Exploration Jan Faigl, 2020 B4M36UIR - Lecture 04: Robotic Exploration

Challenges in Robotic Information Gathering

Where to take new measurements?

To improve the phenomena model.

What locations visit first?

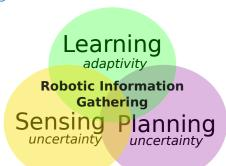
On-line decision-making.

■ How to efficiently utilize more robots?

To divide the task between the robots/

How to navigate robots to the selected locations?

Improve Localization vs Model.



How to address all these aspects altogether to find a cost-efficient solution using in-situ decisions?



Jan Faigl, 2020

6 / 47

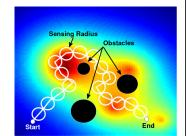
Robotic Information Gathering

Informative Motion Planning

 Robotic information gathering can be considered as the informative motion planning problem to a determine trajectory \mathcal{P}^* such that

 $\mathcal{P}^* = \operatorname{argmax}_{\mathcal{P} \in \mathcal{W}} I(\mathcal{P})$, such that $c(\mathcal{P}) \leq B$, where

- \blacksquare Ψ is the space of all possible robot trajectories.
- $I(\mathcal{P})$ is the information gathered along the trajectory \mathcal{P} ,
- $c(\mathcal{P})$ is the cost of \mathcal{P} and \mathcal{B} is the allowed budget.
- Searching the space of all possible trajectories is complex and demanding problem.
- A discretized problem can be solved by combinatorial optimization techniques. Usually scale poorly with the size of the problem.
- A trajectory is from a continuous domain.
- Sampling-based motion planning techniques can be employed for finding maximally informative trajectories.





Hollinger, G., Sukhatme, G. (2014): Sampling-based robotic information gathering algorithms. IJRR.



Robotic Information Gathering and Multi-Goal Planning

- Robotic information gathering aims to determine an optimal solution to collect the most relevant data (measurements) in a cost-efficient way.
 - It builds on a simple path and trajectory planning point-to-point planning.
 - It may consist of determining locations to be visited and a combinatorial optimization problem to determine the sequence to visit the locations.
- It can be considered a general problem for various tasks and missions, including online decisionmaking.
 - Informative path/motion planning and persistent monitoring.
 - Robotic exploration create a map of the environment as quickly as possible.

and determining a plan according to the particular assumptions and constraints; a plan that is then executed by the robots.

- Inspection planning Find a shortest tour to inspect the given environment.
- Surveillance planning Find the shortest (a cost-efficient) tour to periodically monitor/capture the given objects/regions of interest.
- Data collection planning Determine a cost-efficient path to collect data from the sensor stations (locations).
- In both cases, multi-goal path planning allows solving (or improving the performance) of the particular missions.

Jan Faigl, 2020 Robotic Information Gathering

Persistent Monitoring of Spatiotemporal Phenomena

- Persistent environment monitoring is an example of the robotic information gathering mission.
- It stands to determine suitable locations to collect data about the studied phenomenon.
- Determine a cost-efficient path to visit the locations, e.g., considering a limited travel budget.
- Collect data and update the phenomenon model.
- Search for the next locations to improve the model.
- Robotic information gathering is challenging problem.
 - Optimal sampling design to Determine locations to be visited w.r.t. the mission objective.
 - Trajectory planning Path/motion planning to find optimal paths/trajectories.
 - Multi-goal path/motion planning for an optimal sequence of visits to the locations.
 - Solutions have to respect, e.g., kinematic and kinodynamic constraints, collision-free paths. In general, the problem is very challenging, and therefore, we consider the most important and relevant constraints, i.e., we address the problem under particular assumptions.



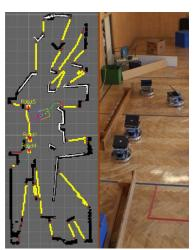
B4M36UIR - Lecture 04: Robotic Exploration B4M36UIR - Lecture 04: Robotic Exploration Jan Faigl, 2020

Robotic Exploration of Unknown Environment

 Robotic exploration is a fundamental problem of robotic information gathering.

How to efficiently utilize a group of mobile robots to create a map of an unknown environment autonomously?

- Performance indicators vs. constraints.
 - Indicators time, energy, map quality.
 - Constraints no. of robots, communication.
- Performance in a real mission depends on the on-line decision-making
- It includes multiple challenges:
 - Map building and localization;
 - Determination of the navigational waypoints; Where to go next?
 - Path planning and navigation to the waypoints;
 - Coordination of the actions (multi-robot team).




Courtesy of M. Kulich

Mobile Robot Exploration

- Create a map of the environment.
- **Frontier**-based approach. Yamauchi (1997)
- Occupancy grid map. Moravec and Elfes (1985)
- Laser scanner sensor.
- Next-best-view approach. Select the next robot goal
- Performance metric, e.g.,

Time to create a map of the whole environment

vs. time to search entity in a search-and-rescue mission.



B4M36UIR - Lecture 04: Robotic Exploration Jan Faigl, 2020


B4M36UIR - Lecture 04: Robotic Exploration

Environment Representation

Environment Representation – Mapping and Occupancy Grid

■ The robot uses its sensors to build a map of the environment.

- The robot should be localized to integrate new sensor measurements into a globally consistent map.
- Simultaneous Localization and Mapping (SLAM).
 - The robot uses the map being built to localize itself.
 - The map is primarily to help to localize the robot.
 - The map is a "side product" of SLAM.
- Grid map discretized world representation.
 - A cell is occupied (an obstacle) or free.
- Occupancy grid map Each cell is a binary random variable modeling the occupancy of the cell.



Courtesy of M. Kulich

Occupancy Grid

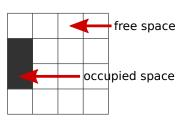
- Assumptions
 - The area of a cell is either completely free or occupied.
 - Cells (random variables) are independent of each other.
 - The state is static.
- A cell is a binary random variable modeling the occupancy of the cell, e.g.,
 - Cell m_i is occupied $p(m_i) = 1$:
 - Cell m_i is not occupied $p(m_i) = 0$;
 - Unknown $p(m_i) = 0.5$.
- Probability distribution of the map *m*

$$p(m) = \prod_i p(m_i).$$

• Estimation of the map from sensor data $z_{1:t}$ and robot poses $x_{1:t}$

$$p(m|z_{1:t},x_{1:t}) = \prod_i p(m_i|z_{1:t},x_{1:t}).$$

Binary Bayes filter - Bayes rule and Markov process assumption.





 $p(m_i) = 0$

Jan Faigl, 2020 B4M36UIR - Lecture 04: Robotic Exploration

Binary Bayes Filter

- Sensor data z_{1:t} and robot poses x_{1:t}.
- Binary random variables are independent and states are static.

$$\begin{split} \rho(m_{l}|z_{1:t},x_{1:t}) & & \text{Bayes rate} \\ \rho(m_{l}|z_{1:t},x_{1:t}) & & \frac{\rho(z_{l}|m_{l},z_{1:t-1},x_{1:t})\rho(m_{l}|z_{1:t-1},x_{1:t})}{\rho(z_{l}|z_{1:t-1},x_{1:t})} \\ & & \text{Markov} & \frac{\rho(z_{l}|m_{l},x_{l})\rho(m_{l}|z_{1:t-1},x_{1:t-1})}{\rho(z_{l}|z_{1:t-1},x_{1:t})} \\ & & \rho(z_{l}|m_{l},x_{l}) & & \frac{\rho(z_{l}|m_{l},z_{l},y_{l})\rho(z_{l},x_{l})}{\rho(m_{l}|x_{l})} \\ \rho(m_{l},z_{1:t},x_{1:t}) & & \frac{\rho(m_{l},z_{1:t},x_{1:t})}{\rho(m_{l}|x_{l},x_{l},y_{l})\rho(z_{l}|x_{l},y_{l},x_{l},x_{l})} \\ & & \frac{\rho(m_{l},z_{1:t},x_{1:t})}{\rho(m_{l}|x_{l},x_{l},y_{l})\rho(z_{l}|x_{l},z_{l},x_{1:t-1})}{\rho(m_{l}|x_{l},x_{l},y_{l})\rho(z_{l}|x_{l},z_{l},x_{l},x_{l-1})} \\ & & \frac{\rho(m_{l},z_{1:t},x_{1:t})}{\rho(m_{l}|x_{l},x_{l},x_{l},x_{l},x_{l})} \end{split}$$

Probability a cell is occupied

$$p(m_i|z_{1:t}, x_{1:t}) = \frac{p(m_i|z_t, x_t)p(z_t|x_t)p(m_i|z_{1:t-1}, x_{1:t-1})}{p(m_i)p(z_t|z_{1:t-1}, x_{1:t})}$$

Probability a cell is not occupied

$$\rho(\neg m_i|z_{1:t},x_{1:t}) = \frac{\rho(\neg m_i|z_t,x_t)\rho(z_t|x_t)\rho(\neg m_i|z_{1:t-1},x_{1:t-1})}{\rho(\neg m_i)\rho(z_t|z_{1:t-1},x_{1:t})}$$

Ratio of the probabilities
$$\frac{p(m_i|z_{1:t}, x_{1:t})}{p(\neg m_i|z_{1:t}, x_{1:t})} = \frac{p(m_i|z_t, x_t)p(m_i|z_{1:t-1}, x_{1:t-1})p(\neg m_i)}{p(\neg m_i|z_t, x_t)p(\neg m_i|z_{1:t-1}, x_{1:t-1})p(m_i)} \\ = \frac{p(m_i|z_t, x_t)p(\neg m_i|z_{1:t-1}, x_{1:t-1})p(\neg m_i)}{1 - p(m_i|z_t, x_t)} \cdot \frac{p(m_i, z_{1:t-1}, x_{1:t-1})}{1 - p(m_i|z_{1:t-1}, x_{1:t-1})} \cdot \frac{1 - p(m_i)}{p(m_i)}$$

- Log odds ratio is defined as $I(x) = \log \frac{p(x)}{1 p(x)}$ and the probability p(x) is $p(x) = 1 \frac{1}{1 e^{f(x)}}$.
- The product modeling the cell m_i based on $z_{1:t}$ and $x_{1:t}$.

$$I(m_i|z_{1:t},x_{1:t}) = \underbrace{I(m_i|z_t,x_t)}_{\text{inverse sensor model}} + \underbrace{I(m_i,|z_{1:t-1},x_{1:t-1})}_{\text{recursive term}} - \underbrace{I(m_i)}_{\text{prior}}$$



Jan Faigl, 2020 B4M36UIR - Lecture 04: Robotic Exploration Environment Representation

Frontier-based Exploration

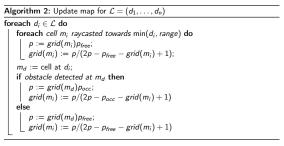
15 / 47 Jan Faigl, 2020

Environment Representation

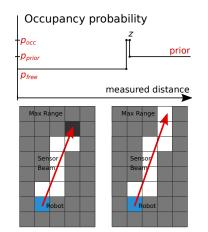
Laser Sensor Model

Jan Faigl, 2020

- The model is "sharp" with the precise obstacle detection.
- For the range measurement d_i , update the grid cells along a sensor beam, e.g., using Bresenham's algorithm.



Multiple cells can be updated by beam raycasting.



J. Amanatides and A. Woo (1987), A Fast Voxel Traversal Algorithm for Ray Tracing, Eurographics. X. Wu (1991), An Efficient Antialiasing Technique, SIGGRAPH Computer Graphics.



Occupancy Mapping Algorithm

Algorithm 1: OccupancyGridMapping($\{l_{t-1,i}\}, x_t, z_t$)

foreach
$$m_i$$
 of the map m do

if m_i in the perceptual field of z_t then

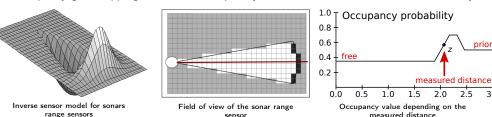
 $l_{t,i} := l_{t-1,i} + \text{inv_sensor_model}(m_i, x_t, z_t) - l_0;$

else

 $l_{t,i} := l_{t-1,i};$

return $\{l_{t,i}\}$

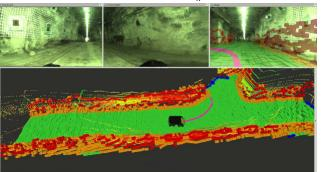
Occupancy grid mapping has been developed by Moravec and Elfes in mid 80'ies for noisy sonars.



B4M36UIR - Lecture 04: Robotic Exploration

2.5D Environment Representation – Elevation Map

An extension of the 2D occupancy map to 2.5D elevation map, where each cell includes information about the terrain elevation, e.g., using $h_k = \frac{\sigma_k^2 h_{k-1} + \sigma_{k-1}^2 z_k}{\sigma_k^2 + \sigma_{k-1}^2} \quad \sigma_k^2 = \frac{\sigma_k^2 \sigma_{k-1}^2}{\sigma_k^2 + \sigma_{k-1}^2}$ Kalman filter update for elevation h after observation z_k .



Bayer, J. and Faigl, J.: Speeded Up Elevation Map for Exploration of Large-Scale Subterranean Environments, 2019 Modelling and Simulation for Autonomous Systems (MESAS), 2020, pp. 190-202.




B4M36UIR - Lecture 04: Robotic Exploration Jan Faigl, 2020 B4M36UIR - Lecture 04: Robotic Exploration

3D Occupancy Grid Environment Representation – OctoMap

■ The idea of the occupancy grid can be extended to 3D using octrees — OctoMap.

https://octomap.github.io/, http://wiki.ros.org/octomap Hornung, A., Wurm, K.M., Bennewitz, M., Stachniss, C., and Burgard, W. 2013, Octomap: An Efficient Probabilistic 3d Mapping Framework Based on Octrees, Autonomous Robots, 34:189-206.



Courtesy of the CTU-CRAS-NORLAB team, 2020 - https://robotics.fel.cvut.cz/cras/darpa-subt/

B4M36UIR - Lecture 04: Robotic Exploration

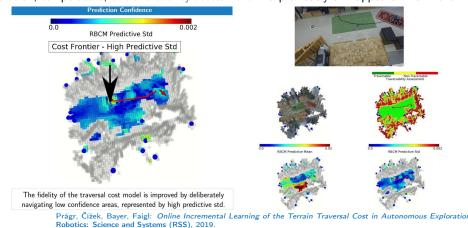
Environment Representation

Frontier-based Exploration

Kriging in Spatial Modeling

Jan Faigl, 2020

• The robot can build a model of phenomena underlying the spatial model, such as pollution, radiation, temperature, or traversability assessment in a previously unmapped environment.



Environment Representation: Unbound by Resolution

- Normal Distribution Transform Occupancy Map (NDT-OM)
 - Each cell is described by a (set of) normal distribution(s).

Saarinen, J., Andreasson, H., Stoyanov, T., Ala-Luhtala, J., Lilienthal, A.J.: Normal Distributions Transform Occupancy Maps: Application to large-scale online 3D mapping, ICRA, 2013.

- Gaussian Processes (GPs) might model occupancy or elevation as a function of position - fill in gaps between measurements.
 - Gaussian Process predicts a normal distribution description of prediction uncertainty.

Vasudevan, S., Ramos, F., Nettleton, E., Durrant-Whyte, H., Blair, A.: Gaussian Process Modeling of Large Scale Terrain, ICRA, 2009.

Ruiz, A.V., Olariu, C.: A General Algorithm for Explorationwith Gaussian Processes in Complex, Unknown Environments, ICRA, 2015.

■ Gaussian Mixture Models (GMMs) can model observed surfaces. O'Meadhra, C., Tabib, W., Michael, N.: Variable Resolution Occupancy Mapping using Gaussian Mixture Models, IEEE Robotics and Automation Letters, 2019.

Tabib, W., Goel, K., Yao, John, Dabhi, M., Boirum, C., Michael, N.: Real-Time



Elevation map generated by neural network GP



Environment Representation

B4M36UIR - Lecture 04: Robotic Exploration

Information Theoretic Approaches

Frontier-based Exploration

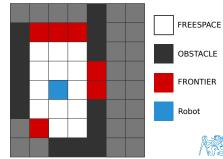
- The basic idea of the frontier based exploration is a navigation of the mobile robot towards Yamauchi: A frontier-based approach for autonomous exploration, CIRA 1997. unknown regions.
- Frontier a border of the known free space and unknown regions of the environment.
- Based on the probability of individual cells in the occupancy grid, cells are classified into three classes, e.g.,

• FREESPACE: $p(m_i) < 0.4$; • UNKNOWN: $0.4 \le p(m_i) \le 0.6$;

• OBSTACLE: $p(m_i) > 0.6$.

- Frontier cell is a FREESPACE cell that is incident with an UNKNOWN cell.
- Frontier cells as the navigation waypoints have to be reachable, e.g., after obstacle growing.

Use grid-based path planning



B4M36UIR - Lecture 04: Robotic Exploration

Several improvements have been proposed in the literature

Introducing utility based on the expected covered area from a

Map segmentation for identification of rooms and exploration of

Consider a longer planning horizon as a solution to the Traveling

Representatives of free edges – Frontier cells are formed into

connected components that represent the free edges.

particular location (frontier cell).

the whole room by a single robot.

Salesman Problem (TSP).

Environments, IJRR, 2012.

Improvements of the basic Frontier-based Exploration

González-Baños, Latombe: Navigation Strategies for Exploring Indoor

Holz, Basilico, Amigoni, Behnke: A Comparative Evaluation of Explo-

Zlot, Stentz (2006), Kulich, Faigl (2011, 2012)

ration Strategies and Heuristics to Improve Them, ECMR, 2011.

Frontier-based Exploration Strategy

Algorithm 3: Frontier-based Exploration

map := init(robot, scan);

while there are some reachable frontiers do

Update occupancy map using new sensor data and Bayes rule;

 $\mathcal{M} := \mathsf{Created} \ \mathsf{grid} \ \mathsf{map} \ \mathsf{from} \ \mathsf{map} \ \mathsf{using} \ \mathsf{thresholding}$

 $\mathcal{M} :=$ Grow obstacle according to the dimension of the robot:

 $\mathcal{F} := \text{Determine frontier cells from } \mathcal{M}$:

 $\mathcal{F} := \text{Filter out unreachable frontiers from } \mathcal{F}$:

f :=Select the closest frontier from \mathcal{F} , e.g. using shortest path; path := Plan a path from the current robot position to f;

Navigate robot towards f along path (for a while),

- Exploration is an iterative decision-making process with simultaneous localization and mapping running in parallel.
- Based on the current map of the environment, new goals location candidates are generated from the frontier cells.
- Candidate locations are examined, and the "most suitable" (closest) goal (frontier cell) is selected as a new goal location.

Path planning is performed during the examination of candidates.

• The robot is navigated towards the goal until the "replanning" is triggered.





Jan Faigl, 2020 B4M36UIR - Lecture 04: Robotic Exploration

Jan Faigl, 2020

Kulich, Faigl (2011, 2013)

Frontier-based Exploration

Frontier-based Exploration

Variants of the Distance Cost

- Simple robot-goal distance next-best view.
 - Evaluate all goals using the robot-goal distance.

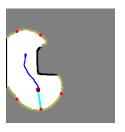
A length of the path from the robot position to the goal candidate..

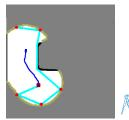
- Greedy goal selection the closest one.
- Using frontier representatives improves the performance a bit.
- TSP distance cost Non-myopic next-best view.
 - Consider visitations of all goals.

Solve the associated traveling salesman problem (TSP).

- A length of the tour visiting all goals.
- Use frontier representatives to avoid large instances of the TSP.
- the TSP distance cost improves performance about 10–30% without further heuristics, e.g., expected coverage (utility).

Kulich, M., Faigl, J. Přeučil, L.: On Distance Utility in the Exploration Task, ICRA, 2011.







26 / 47

Frontier Representatives – Frontier Clusters

- An omnidirectional sensor with a non-zero sensing range can cover multiple frontier cells.
- Group frontier cells to the so-called free-edges single connected components.

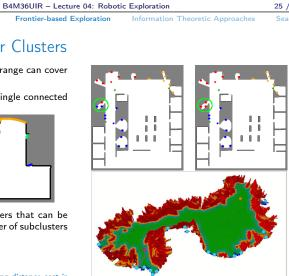


 Split large clusters (of the size f) to smaller clusters that can be covered by the sensor range D; determine the number of subclusters n_r and use k-means clustering.

$$n_r = 1 + \lfloor \frac{f}{1.8D} + 0.5 \rfloor.$$

Faigl, J., Kulich, M., and Přeučil, L.: Goal assignment using distance cost in

It reduces the number of goal candidates and yields navigation towards middle locations of the free-edges.



Jan Faigl, 2020

B4M36UIR - Lecture 04: Robotic Exploration

B4M36UIR - Lecture 04: Robotic Exploration

Multi-robot Exploration

- Multi-robot exploration is a problem to efficiently utilize a group of (mobile) robots to autonomously create a model of a priory unknown environment.
- Uncoordinated approach Each robot independently explores the environment, e.g., by following the closest frontier.
- Centralized approaches a central authority assigns the goals, and the goal assignment can be viewed as the task allocation problem.
 - Various strategies have been proposed, such as greedy assignment, Hungarian assignment, and multiple traveling salesman problem assignments.
 - Considering communication between the exploring units, we can further establish distributed task allocation.
- Decentralized approaches Each robot selects its own goal and solves the task allocation based on its (limited) information about other robots.

Existing communication between the exploring units can improve the performance, but it is generally not mandatory for "true" decentralized approaches.



Multi-robot Exploration – Overview of Centralized Strategy

- We need to assign navigation waypoint to each robot that can be formulated as the task-allocation problem.
- Multi-robot exploration as an iterative procedure.
- 1. Initialize the occupancy grid Occ.
- 2. $\mathcal{M} \leftarrow \text{create navigation grid}(Occ)$. cells of M have values {freespace, obstacle, unknown}
- 3. $\mathbf{F} \leftarrow \text{detect frontiers}(\mathcal{M})$.
- 4. Goal candidates $G \leftarrow \text{generate}(F)$
- 5. Assign next goals to each robot $r \in R$, $(\langle r_1, g_{r_1} \rangle, \dots, \langle r_m, g_{r_m} \rangle) = \operatorname{assign}(\boldsymbol{R}, \boldsymbol{G}, \mathcal{M}).$
- 6. Create a plan P_i for each pair $\langle r_i, g_r \rangle$.

consisting of simple operations

- 7. Perform each plan up to s_{max} operations. At each step, update Occ using new sensor measurements
- 8. If |G| == 0 exploration finished, otherwise go to Step 2.



- Several parts of the exploration procedure are important regarding decisionmaking and achieved performance.
 - How to determine goal candidates from the the frontiers?
 - How to plan a paths and assign the goals to the robots?
 - How to navigate the robots towards the goal?
 - When to replan?

Jan Faigl, 2020

28 / 47

B4M36UIR - Lecture 04: Robotic Exploration

Frontier-based Exploration

Frontier-based Exploration


Exploration Procedure – Decision-Making Parts

- 1. Initialize set of plans for *m* robots, $\mathcal{P} = (P_1, \dots, P_m), P_i = \emptyset$.
- 2. Repeat
- 2.1 Navigate robots using the plans \mathcal{P} :
- 2.2 Collect new measurements:
- 2.3 Update the navigation map \mathcal{M} :

Until replanning condition is met.

- 3. Determine goal candidates G from M.
- 4. If $|\mathbf{G}| > 0$ assign goals to the robots
 - $(\langle r_1, g_{r_1} \rangle, \dots, \langle r_m, g_{r_m} \rangle) = \operatorname{assign}(\boldsymbol{R}, \boldsymbol{G}, \mathcal{M}),$ $r_i \in \boldsymbol{R}, g_{r_i} \in \boldsymbol{G}$;
 - Plan paths to the assigned goals $\mathcal{P} = \mathsf{plan}(\langle r_1, g_{r_1} \rangle, \dots, \langle r_m, g_{r_m} \rangle, \mathcal{M});$
 - Go to Step 2.
- 5. Stop all robots or navigate them to the depot.

All reachable parts of the environment are explored.



Determination of goal locations and path (cost)



Goal Assignment Strategies - Task Allocation Algorithms

Exploration strategy can be formulated as the task-allocation problem

$$(\langle r_1, g_{r_1} \rangle, \dots, \langle r_m, g_{r_m} \rangle) = \operatorname{assign}(\boldsymbol{R}, \boldsymbol{G}(t), \mathcal{M}),$$

where \mathcal{M} is the current map.

1. Greedy Assignment

Randomized greedy selection of the closest goal candidate.

Yamauchi B., Robotics and Autonomous Systems 29, 1999

2. Iterative Assignment

• Centralized variant of the broadcast of local eligibility algorithm (BLE).

Werger, B., Mataric, M., Distributed Autonomous Robotic Systems 4, 2001

3. Hungarian Assignment

 Optimal solution of the task-allocation problem for assignment of n goals and m robots in $O(n^3)$. For n < m: use Iterative assignment or dummy tasks; For n > m: add dummy robots with costly assignments.

Stachniss, C., C implementation of the Hungarian method, 2004

4. Multiple Traveling Salesman Problem - MTSP Assignment

cluster-first, route-second, the TSP distance cost.



B4M36UIR - Lecture 04: Robotic Exploration 30 / 47 Jan Faigl, 2020 B4M36UIR - Lecture 04: Robotic Exploration Jan Faigl, 2020

Performance of the MTSP vs Hungarian Algorithm

MTSP-based Task-Allocation Approach

- Task-allocation problem as the Multiple Traveling Salesman Problem (MTSP).
- m-TSP heuristic ⟨cluster-first, route-second⟩
 - 1. Cluster the goal candidates G to m clusters (using k-means)

$$\mathbf{C} = \{C_1, \ldots, C_m\}, C_i \subseteq \mathbf{G}.$$

- 2. For each robot $r_i \in R$, $i \in \{1, ..., m\}$ select the next goal g_i from C_i using the TSP distance cost. Kulich et al., ICRA (2011)
 - Solve the TSP on the set $C_i \cup \{r_i\}$ the tour starts at r_i .
 - The next robot goal g_i is the first goal of the found TSP tour.

Faigl, J., Kulich, M., Přeučil, L.: Goal Assignment using Distance Cost in Multi-Robot Exploration, IROS 2012.



B4M36UIR - Lecture 04: Robotic Exploration

32 / 47

Jan Faigl, 2020

B4M36UIR - Lecture 04: Robotic Exploration

Frontier-based Exploration

MTSP

Jan Faigl, 2020

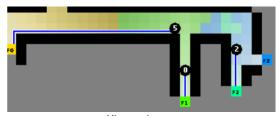
Frontier-based Exploration

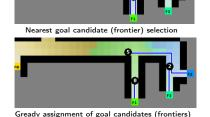
Hungarian

Replanning as quickly as possible; $m=3, \rho=3$ m – The MTSP assignment provides better performance.

MinPos: Decentralized Exporation Strategy

- The robot solves the task allocation based on its (limited) information about other robots.
- **Assumption**: the distance cost matrix C between robots \mathcal{R} and frontiers \mathcal{F} are known to all In practice, it requires the robots to share the map of the whole environment, which might robots. not be feasible, and therefore, approximations can be employed.
- Each robot ranks each frontier using the relative distance of the robots to the frontier cell (goal candidate).
- The robot is assigned the goal with the minimum rank.





Minpos assignment

Bautin, A., Simonin, O., Charpillet, F.: MinPos: A Novel Frontier Allocation Algorithmfor Multi-robot Exploration, ICIRA, 2012. Faigl, J., Simonin, O., Charpillet, F.: Comparison of Task-Allocation Algorithms in Frontier-Based Multi-robot Exploration,

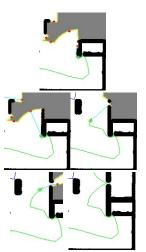
European Conference on Multi-Agent Systems, EUMAS, 2014. B4M36UIR - Lecture 04: Robotic Exploration

Influence of Decision-Making – Exploration Strategy

- The exploration performance depends on the whole solution, albeit we can have "best" possible solutions of each part.
- Locally optimal Hungarian algorithm might not necessarily provide better solutions than for example the MTSP-based approach.
- A solution of the particular sub-task (i.e., goal candidate selection) might have side effects that are exhibited during the missions - depending on the utilized navigation technique.
 - Vector Field Histogram (VFH) slows down the robot close to the obstacles.

Borenstein, J. and Koren, Y.: The vector field histogram-fast obstacle avoidance for mobile robots, IEEE Transactions on Robotics, 1991.

A side effect of the representatives of free edges is that goal candidates are "in the middle of free-edges" and the robot is navigated towards them, which results in faster motion because it is relatively far from the obstacles.



It is all related to simplifications we made to solve the challenging autonomous exploration.

Jan Faigl, 2020 B4M36UIR - Lecture 04: Robotic Exploration 35 / 47

Information Theory in Robotic Information Gathering

- Frontier-based exploration assumes perfect knowledge about the robot states and the utility function depends only on the map.
- We can avoid such assumption by defining the control policy as a rule how to select the robot action that reduces the uncertainty of estimate by learning measurements:

$$\operatorname{argmax}_{a \in A} I_{MI}[x; z|a],$$

where A is a set of possible actions, x is a future estimate, and z is future measurement

Mutual information – how much uncertainty of x will be reduced by learning z

$$I_{MI}[x;z] = H[x] - H[x|z],$$

where H[x] is the current entropy, and H[x|z] is future/predicted entropy.

- **Conditional Entropy** H[x|z] is the expected uncertainty of x after learning unknown z (collecting new measurements).
- **Entropy** uncertainty of x: $H[x] = -\int p(x) \log p(x) dx$.




B4M36UIR - Lecture 04: Robotic Exploration

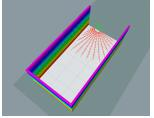
37 / 47

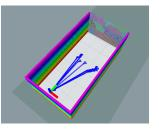
B4M36UIR - Lecture 04: Robotic Exploration

Actions

Actions are shortest paths to cover the frontiers.




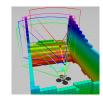





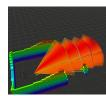
Sampled poses to cover a cluster

Select an action (a path) that maximizes the rate of Cauchy-Schwarz Quadratic Mutual Information











Precise computing of the mutual information is usually not computationally feasible given the size of the action set and the uncertainty of action results.

tribution over the range returns.

Computing Mutual Information in Exploration

We can assume that observation removes all uncertainty from observed areas

$$I_{MI}[x;z] = H[x] - H[x|z] \approx H[x].$$

Sensor placement approach with raycasting of the sensor beam and determination of the dis-

- Then, we can decrease the computational requirements by using simplified approach where the action is selected to maximize the entropy over the sensed regions in the current map.
- We are maximizing maximing mutual information in the sensor placement problem of observing the region with maximum entropy

$$\operatorname{argmax}_{a \in A} \sum_{x \in R(a)} H[p(x)],$$

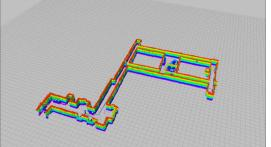
where R(a) represents the region sensed by the action a.

Bourgault, F., Makarenko, A.a., Williams, S.B., Grocholsky, B., Durrant-Whyte, H.F.: Information based adaptive robotic exploration, IROS, 2002.

 Computational cost can be decreased using Cauchy-Schwarz Quadratic Mutual Information (CSQMI) defined similarly to mutual information. Can be evaluated analytically for occupancy grid mapping.

Charrow, B., Liu, S., Kumar, V., Michael, N.: Information-theoretic mapping using Cauchy-Schwarz Quadratic

Example of Autonomous Exploration using CSQMI





Ground vehicle

Aerial vehicle

• Planning with trajectory optimization – determine trajectory maximizing I_{CS} .

Charrow, B., Kahn, G., Patil, S., Liu, S., Goldberg, K., Abbeel, P., Michael, N., Kumar, V.: Information-Theoretic Planning with Trajectory Optimization for Dense 3D Mapping. Robotics: Science and Systems (RSS), 2015.



B4M36UIR - Lecture 04: Robotic Exploration B4M36UIR - Lecture 04: Robotic Exploration Jan Faigl, 2020 Jan Faigl, 2020

Mutual Information in Kriging

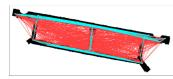
- The GP regressors provide an inbuilt representation of uncertainty their prediction is a normal distribution.
 - The differential entropy of a normal distribution is

$$H(\mathcal{N}(\mu, \sigma^2)) = \frac{1}{2} \log(2\pi e \sigma^2),$$

i.e., it is a function of its variance σ^2 .

- We can employ greedy approach sample at the highest prediction variance.
- Example: Building communication maps
 - A pairwise problem select locations of two robots to sample the communication signal strength.

Quattrini Li. A., Penumarthi, P.K., Banfi, J., Basilico, N., O'Kane, J.M., Rekleitis, I., Nelakuditi, S., Amigoni, F.: Multi-robot online sensing strategies for the construction of communication maps Autonomous Robots 44:299-319, 2020.





B4M36UIR - Lecture 04: Robotic Exploration

41 / 47

Exploration with Position Uncertainty

 A reliable localization is needed to map the environment reliably; thus, we might need to consider both the occupancy and localization mutual information:

$$I = \gamma I_{occupancy} + (1 - \gamma) I_{localization}$$

 $I=\gamma I_{\it occupancy}+(1-\gamma)I_{\it localization}.$ • The localization uncertainty can be based on the entropy

$$\frac{1}{2}\log\left[(2\pi e)^n det P\right],$$

where P is the covariance of location of the robot and localization landmarks.

Bourgault, F., et al.: Information based adaptive robotic exploration, IROS, 2002.

- Summing Shannon's entropy of the map and the differential entropy of the pose leads to scaling issues.
 - The explorer may stricly prefer to improve either its map or localization that can achieved by adjusting γ .
 - We can use the notion of Rényi's entropy

$$H_{\alpha}[P(x)] = \frac{1}{1-\alpha} \log_2(\sum p_i^{\alpha})$$

where for $\alpha \to 1$ its becomes Shannon's entropy.

The utility function of taking an action a is the difference

$$\operatorname{argmax}_{a} \sum_{x \in R(a)} H^{\text{Shannon}} \left[P(x) \right] - H_{1 + \frac{1}{\delta(a)}}^{\text{Rényi}} \left[P(x) \right]$$

where $\delta(a)$ is related to predicted position uncertainty given the action a.

Carrillo, H., Dames, P., Kumar, V., Castellanos, J.A.: Autonomous robotic exploration using a utility function based on Rényi's general theory of entropy, Autonomous Robots, 2018.

Courtesy of the CTU-CRAS-NORLAB team, 2020 - https://robotics.fel.cvut.cz/cras/darpa-subt

Search in Kriging Scenarios


- In exploration scenarios, where we search for some phenomenon, such as searching for a source of radiation or heat, we search for the modeled function's extrema.
- The search strategy needs to balance exploitation and exploration.

Exploration of the current model vs. exploration of unknown parts of the environment.

- Gaussian Process Upper Confidence Bound
 - It addresses the search as a multi-armed bandit problem.
 - The GP-UCB policy to chose the next sampling point x_t is

$$x_t = \operatorname{argmax}_{x \in D} \frac{\mu_{t-1}(x)}{\mu_{t-1}(x)} + \beta_t^{\frac{1}{2}} \sigma_{t-1}(x).$$

Srinivas, N., Krause, A., Kakade, S.M., Seeger, M.: Gaussian process optimization in the bandit setting: no regret and experimental design, ICML 2010.



Wenhao, L., Sycara, K.: Adaptive Sampling and Online Learning in Multi-Robot Sensor Coverage of Gaussian Processes. ICRA, 2018.



Jan Faigl, 2020

Search in Unknown Environments

- A variant of exploration is a search to find objects of interest in an unknown environment.
- In search-and-rescue missions, the performance indicator is the time to find the objects and report their position.
- The map is used for navigation, localization of used artifacts, and decision-making where to search.





B4M36UIR - Lecture 04: Robotic Exploration Jan Faigl, 2020 B4M36UIR - Lecture 04: Robotic Exploration Jan Faigl, 2020

Topics Discussed

Summary of the Lecture

Topics Discussed

Topics Discussed

- Robotic information gathering informative path planning
- Robotic exploration of unknown environment
 - Occupancy grid map
 - Frontier based exploration
 - Exploration procedure and decision-making
 - TSP-based distance cost in frontier-based exploration
 - Multi-robot exploration and task-allocation
- Mutual information and informative path planning

Motivation for semestral project.

• Next: Robotic information gathering and multi-goal planning





Jan Faigl, 2020 B4M36UIR - Lecture 04: Robotic Exploration

46 / 47 Jan Faigl, 2020

B4M36UIR - Lecture 04: Robotic Exploration